

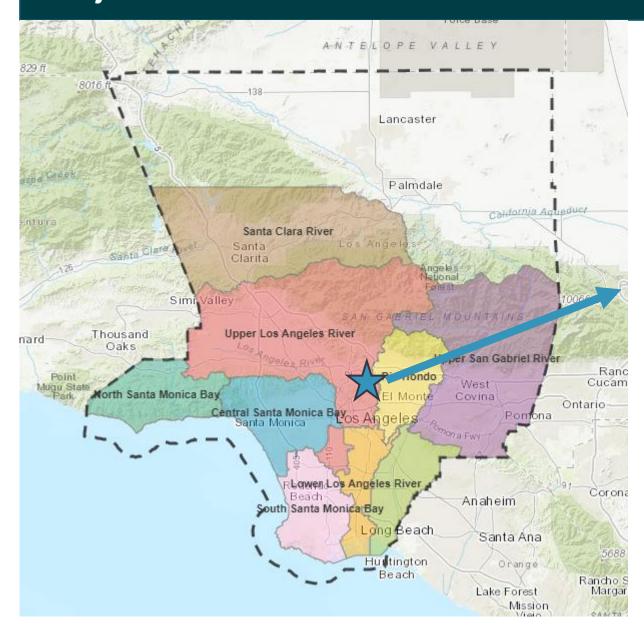
## **Project Overview**

This project proposes an underground infiltration gallery (NDS StormChamber) to be located underneath a soccer field at Arroyo Park.

- Primary Objective:
  - Capture and/or treat stormwater runoff and dry weather flows to achieve compliance with the EWMP goals
- Secondary Objectives:
  - Enhance water supply by providing opportunities for groundwater recharge through infiltration
- Phases for which SCW funding is being requested
  - Planning, Design, Bid and Award and Construction
- Total Funding Requested: \$7,160,127.06











## Project Background

- Project (Lower Arroyo Park) was included in ULAR EWMP (2016).
- Then, it was modified as a set of projects proposed for funding to conduct a Feasibility Study under the SCW TRP and approved under the ULAR WASC SIP in December 2019. Arroyo Park is one of them.
- City of South Pasadena will have
  - enhanced water supply through infiltration and treatment
  - enhanced park space e.g. soccer fields
  - increased drought tolerant/native landscaping
  - new native vegetation, extended walking paths and educational signage
  - naturalistic stream channel along south side of project



### **Partners**

- City of South Pasadena and LACFCD are implementation partners already identified.
- Caltrans, City of Pasadena, South Pasadena Little League, the American Youth Soccer Organization, and Active SGV have expressed support for the project.
- Received a letter of concurrence from the Flood Control District on 7/28/2022.

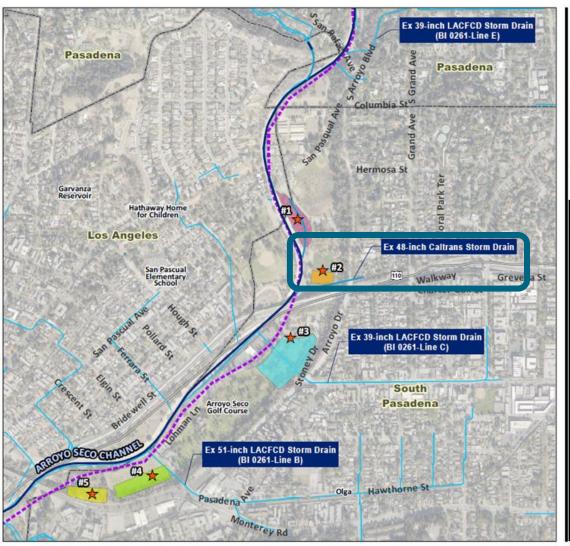


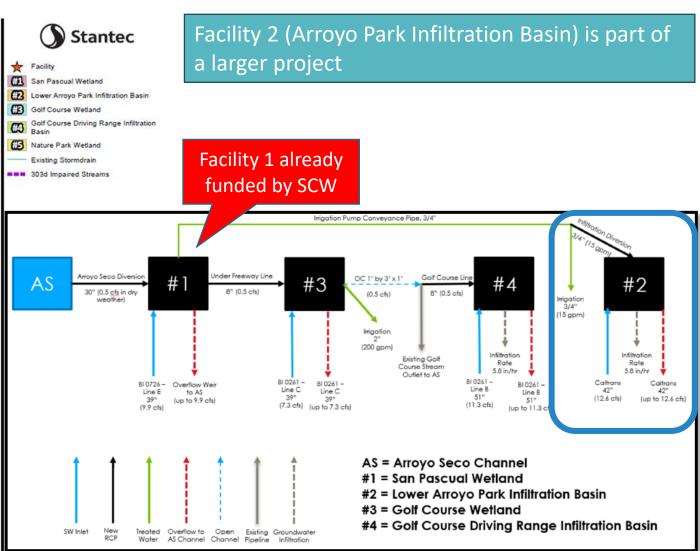






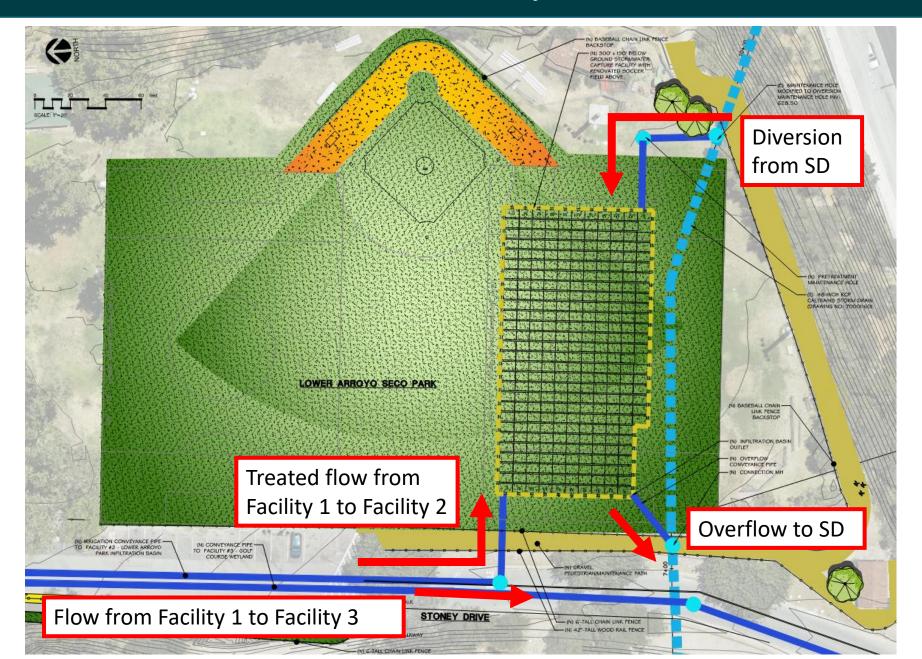
## Project Details - Overview





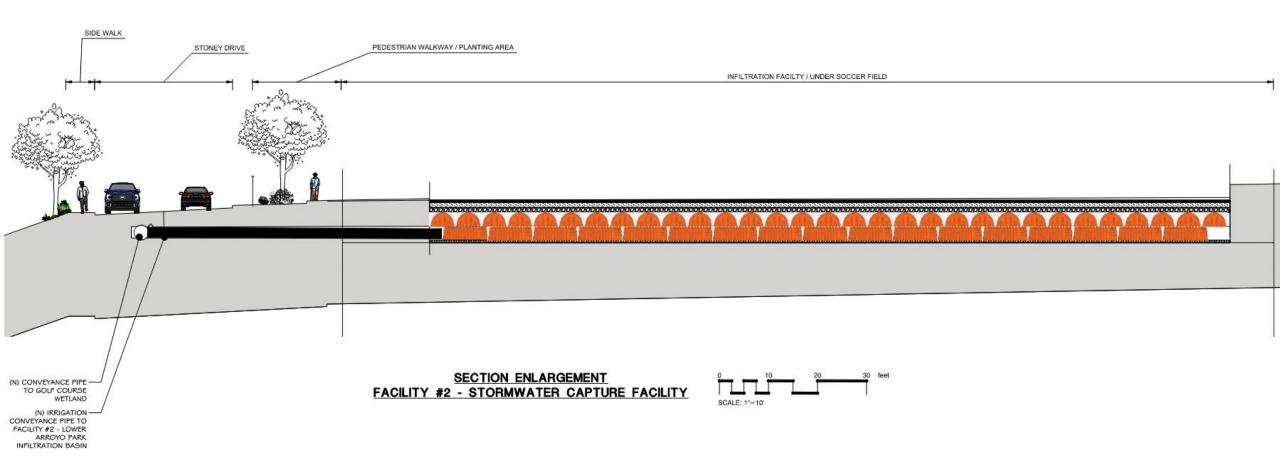


## Project Details – Infiltration Gallery





## Project Details - Infiltration Gallery Section View





## Project Details – Naturalistic Stream





## Project Details - Current Site Conditions

- A geotechnical investigation was conducted on 7/15/21
  - Infiltration Rate: 5.84 in/hr (with FS of 3)
  - Depth to Groundwater: > 50 ft
- A desktop study was completed for the initial engineering analysis of existing site conditions. This included analyzing the site ownership, slope, soil type, site size, proximity to stormwater infrastructure, depth to groundwater, and environmental challenges.
  - This site was deemed ideal due to the following:
    - The sites are located within the Main San Gabriel Groundwater Basin.
    - The sites are owned by the City of South Pasadena.
    - The sites have mild slopes (=10%).
    - The depth to groundwater is greater than 50 feet.
    - The surface soils at the sites promote infiltration.
    - The sites are in close proximity to existing storm drains.
    - The sites do not have plans for future development.



## Cost & Schedule

Phase	Description	Cost	Completion Date
Planning	Associated costs with permits and environmental compliance (including CEQA), pre-design report development, site investigations, and other general reconnaissance during design phase	\$333,407.38	12/2025
Design	Assuming approval occurs in August 2024, the development of 30% design drawings will begin in September 2024. It is assumed that 100% design drawings will be finished by December 2025.	\$580,666.44	12/2025
Bid/Award	Send project out for bid and award to contractors after design phase	\$20,000.00	05/2026
Construction	Assuming approval occurs in August 2024 and design finishes in December 2025, construction would begin in July 2026.	\$9,340,738.24	07/2028
Total		\$10,274,812.06	

- Total Life-Cycle Cost: \$12,208,797.30 over 30 years
- Annualized Life-Cycle Cost: \$653,453.40
- Annual Cost for Maintenance, Operation, & Monitoring: \$103,513.00



## Funding Request

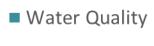
Year	SCW Funding Requested	Phase	Efforts during Phase and Year
1	\$333,407.38	Planning	Obtaining permits and engaging in environmental compliance (including CEQA) and other reconnaissance during design phase
1	\$580,666.44	Design	Formal design drawings will be developed for the project (30% - 100%).
2	\$20,000	Bid/Award	Send project out for bid and award to contractors after design phase
2	\$6,226,053.24	Construction	Construction of the project will begin during 2026.
TOTAL	\$7,160,127.06		

- Leveraged Funding from Caltrans Cooperative Implementation Agreement (CIA) dated 6/7/23: \$3,114,685.00 (30.3% of total project cost)
- Future potential SCW funding requests may arise for the remaining two facilities for the Arroyo Seco Projects

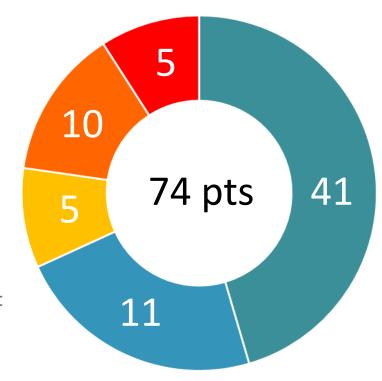
12



## Score as confirmed by the Scoring Committee



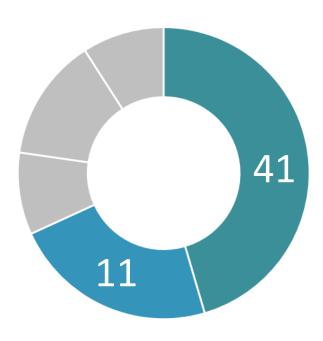
- Water Supply
- Community Investment Benefits
- Nature Based Solutions
- Leveraged Funds and Community Support



The Scoring Committee confirmed this score on 12/7/2023



## Water Quality & Water Supply Benefits

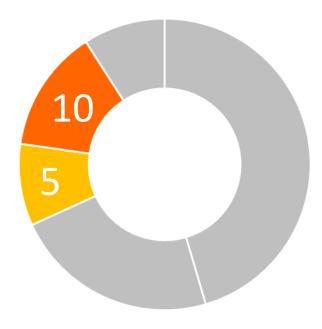


The Scoring Committee confirmed this score on 12/7/2023

- Primary mechanisms that achieve Water Quality and Water Supply Benefits claimed
- The project will be sized to capture, bioretain, and infiltrate runoff associated with the 24-hour, 85<sup>th</sup> percentile storm.
- Wet Weather Project
- Tributary Area: 165 acres
- 24-hour BMP Capacity: 5.61 ac-ft
- 10-yr Primary Pollutant Reduction (Total Zinc): 97.6%
- 10-yr Secondary Pollutant Reduction (Total Copper): 97%
- Annual Water Supply Volume: 57.55 ac-ft
- Water Supply Aquifer: Main San Gabriel Groundwater Basin
- Water Supply Cost Effectiveness: 5.61 ac-ft/\$9.34M (0.60)
- Water Quality Cost Effectiveness: \$11,355/ac-ft



## Community Investment Benefits and Nature Based Solutions



The Scoring Committee confirmed this score on 12/7/2023

### Community Investment Benefits

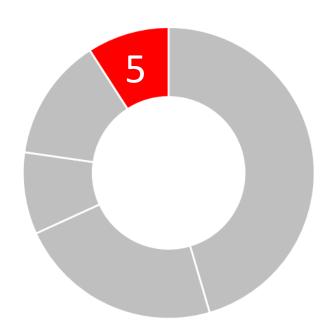
- Enhance park space through addition of native plants
- Enhance existing soccer fields
- Increase number of trees and vegetation to increase shade and reduce local heat island effects

#### Nature Based Solutions

- Installation of a below-ground infiltration system to decrease the impact of pollutants in stormwater
- Addition of native vegetation, including trees and shrubs.



## Leveraging Funds and Community Support



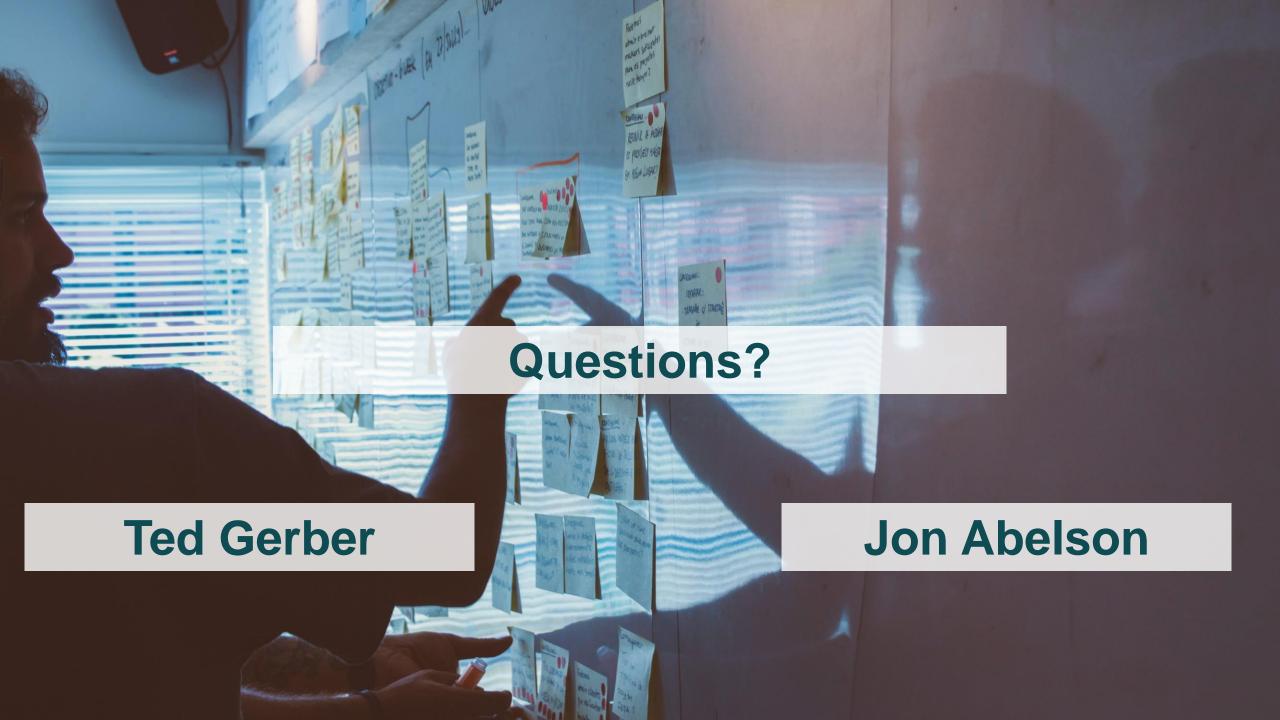
The Scoring Committee confirmed this score on 12/7/2023

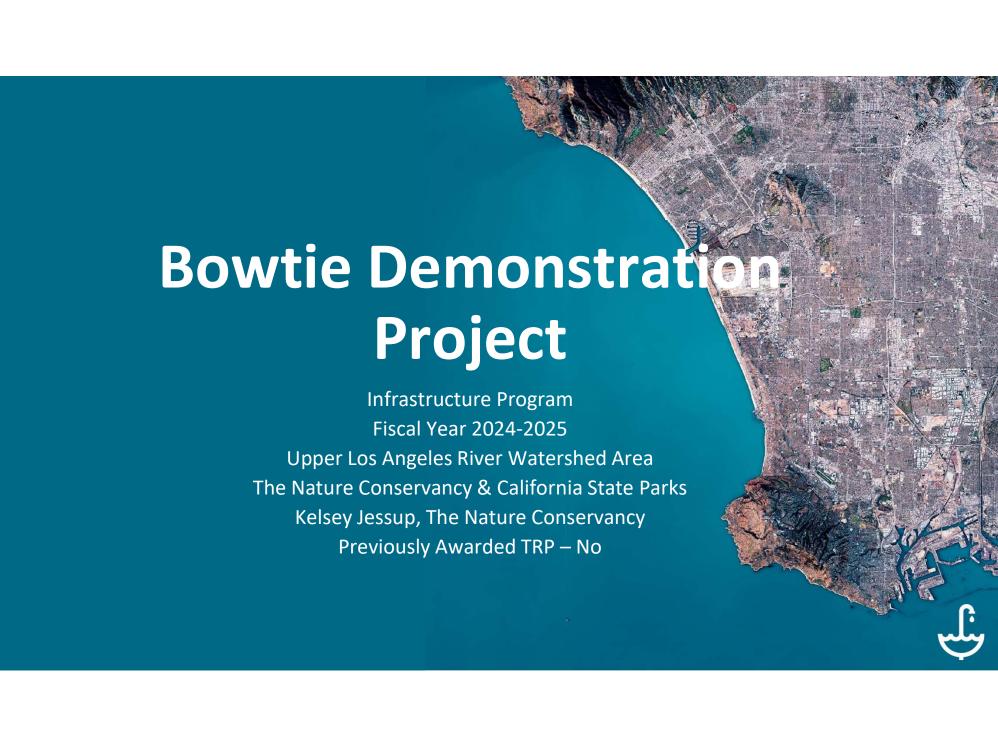
### Leveraging Funds

- Caltrans CIA Commitment of \$3,114,685
- 30.3% funding matched

#### Community Support

- This project is supported by Caltrans, City of Pasadena, South Pasadena Little League, the American Youth Soccer Organization, and Active SGV.
- City of South Pasadena and LACFCD met with several key stakeholders during 12/2021 and implemented into the preliminary design report.
- If funded, this project will continue outreach to the impacted community to seek input on construction scheduling and other potential impacts.





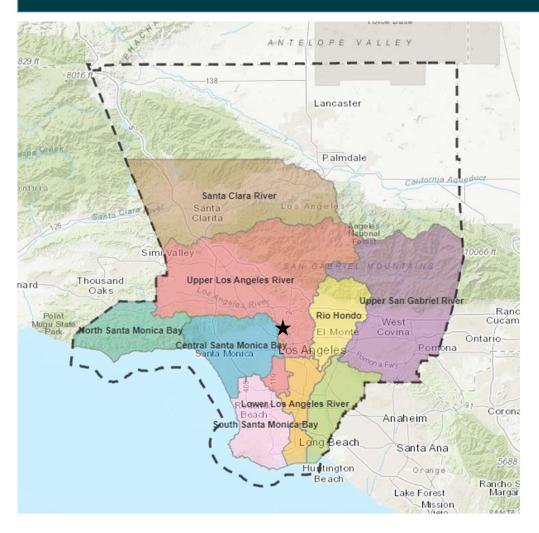
## **Project Overview**

The Project is a multi-benefit stormwater management and habitat enhancement demonstration project along the LA River.

- Primary Objective: Improve water quality
- Secondary Objectives: Enhance LA River habitat
- Project Status: SCW funding is being requested for O&M
- Total Funding Requested: \$1,833,790.00

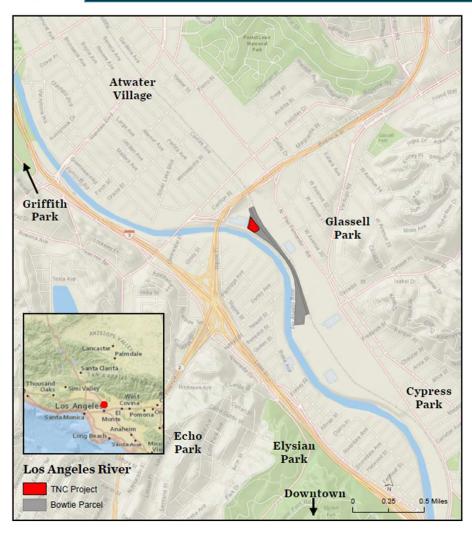






 The Project is located within the Upper Los Angeles River Watershed Area

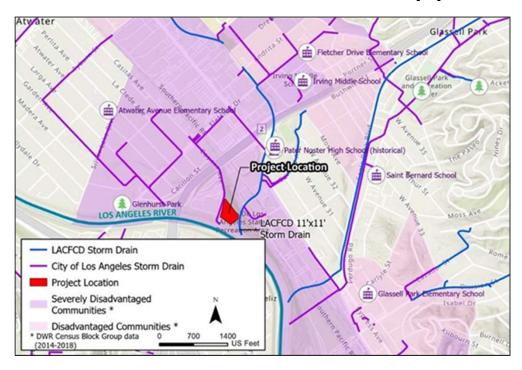


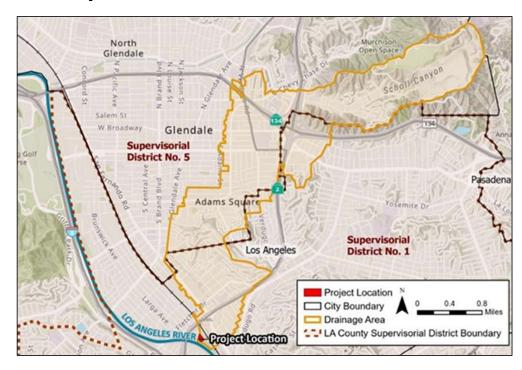


The Project is located within the City of Los Angeles and will benefit the Cities of Los Angeles and Glendale

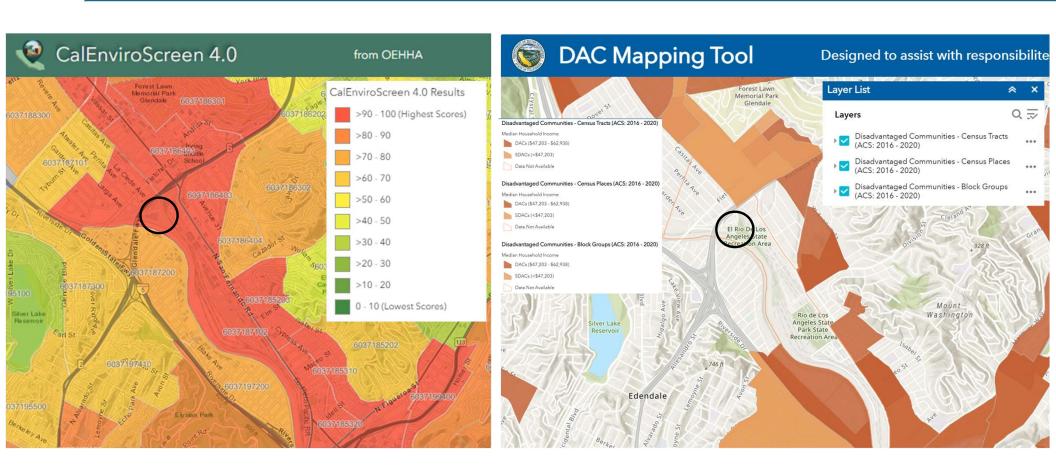


# The Project will capture water from a catchment area of approximately 2800-acres





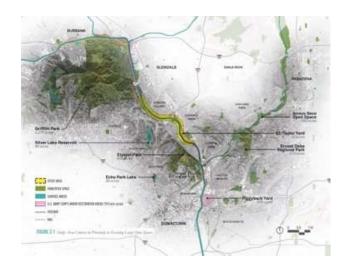


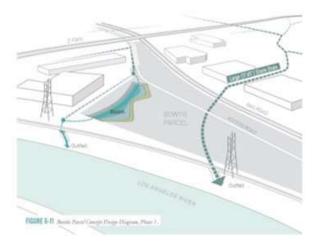




### **Project Background**

- Why was the Project Location selected & how was the Project developed?
- In 2016, TNC completed a study of historic ecology, historic and existing hydrological and hydraulic conditions, & a year of biological surveys of a 2.5 mile stretch of the LA River.
- TNC used a matrix of criteria to select two sites within the Study Area to examine & develop conceptual designs.
- The Bowtie Parcel was selected as the optimal location for siting a project with multiple benefits including water quality improvements and increased wildlife habitat.
- Stantec was brought on in 2022 to complete design & permitting for the Project.
- Which regional water management plan includes the proposed project?
- Upper Los Angeles River subregion of Integrated Regional Water Management Plan







### **Project Background**

#### Description of benefits to municipality/municipalities

- The project will capture and treat dry-weather stormwater flows from a highly industrial and commercial area.
  - Maximum measured dry weather flow is 0.33 cfs
  - Once dry weather flow is collected and treated, the fill and draw pump will outflow 0.5 cfs
- The project will address the primary and secondary pollutants of concern: bacteria (fecal coliform), copper (dissolved and total) and zinc (dissolved and total).
  - Debris Separating Baffle Box retains 100% trash and debris => 5mm diameter
  - Media Filter System reported 85% removal TSS, 70% removal of phosphorus, 99% removal of oil and grease, 72-98% removal of copper, lead & zinc, and 68% removal of bacteria.

#### Description of benefits to Disadvantaged Communities

- The project is in and surrounded by disadvantaged and severely disadvantaged communities. The project will
  improve urban runoff water quality entering the Los Angeles River & will provide the following benefits to
  the community.
  - Creates, enhances, and restores park space, habitat, and wetland space
  - Improves public access to waterways
  - Creates and enhances new recreational opportunities
  - Reduces heat local island effect and increase shade
  - Increases shade and the number of trees and vegetation at the site location
  - Improve flood management, flood conveyance, or flood risk mitigation



#### **Partners**

- Who are the implementation partners already identified?
- CA State Parks
- City of Los Angeles
- **Mountains Recreation & Conservation Authority**
- Army Corps of Engineers
- What communities or groups have expressed support for the project?
- **Neighborhood Councils:** 
  - Elysian Valley Riverside, Atwater Village, Glassell Park
- **Anahuak Youth Sports Association**
- Los Angeles River State Park Partners
- Representative Adam B. Schiff
- Senator Maria Elena Durazo
- Supervisor Sheila Kuehl
- Supervisor Hilda L. Solis
- Clockshop
- Friends of the LA River
- 100-Acre Partnership







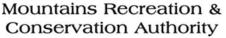






of Engineers®



























### **Partners**

- Have you received a letter of concurrence from the municipality (if needed) Yes
- Have you received a letter of concurrence from the Flood Control District (if needed) Yes
- Have you yet engaged the appropriate vector control district about the project concept? Yes



#### **Ongoing**

Monthly attendance at four local Neighborhood Council (NC) meetings since 2019

#### January 2022

Compensated site visit with tribal representatives

#### **Summer 2023**

Preliminary presentations and conversations with NCs to discuss ideas for project remediation

2022

#### Spring 2023

2023

Bilingual community meeting about 90% project design and public comment opportunities, co-led with Anahuak

Site visit and discussion with unhoused community advocacy organization

#### **Summer 2023**

4 Bilingual, multi-generational, native plant workshops

**TODAY** 

2024

2019 2020

#### **Spring 2019 - Spring 2020**

Nature-based project community priorities scope led by Mujeres de la Tierra, FoLAR, and Prevention Institute

#### 2021

State Parks conceptual design community engagement

#### Summer - Fall 2022

Celebrating brownfield transformation through a two-month soccer tournament and 4 community conversations, led by Anahuak Youth Sports Association (Anahuak)



**FROM COMMUNITY OUTREACH TO COMMUNITY CONNECTIONS** 



Photo credit: Pea Nunez











Photo by Gina Clyne courtesy of Clockshop





**BUILDING** 





COMMUNITY PRIORITIES



CONSISTENCY



**TRANSPARENCY** 



**TIMELINESS** 



**GRASSROOTS** 



LISTENING



**RECIPROCITY** 



Table 5. Summary of Community Priorities and State Parks' Commitments to the Community

Community Values	Community Priorities	State Parks' Commitments
Nature and Habitat Restoration	Design with native landscaping features     Restore wetland habitat and support wildlife	Develop the project with site- appropriate native habitats and restoration as key components
Open Spaces	Provide opportunities for the community to interact with the landscape, such as: Accessible trails Tree canopied seating areas Green open spaces for picnicking	Balance the desire of supporting wildlife and habitat while also providing opportunities for people to enjoy nature and open space
Safety and Accessibility	Identify adequate access points to the park to ensure safety and accessibility     Confirm safety protocols of the site (treat contaminated soil, assess flood and storm risks, erect safety barriers near the river)     Provide support to the unhoused community in the area	Design a park that will be both safe and comfortable for the wide variety of park users
Land Sovereignty and History	Honor and value the history of the project's land through:     Land acknowledgements     Educational programs on history of local indigenous people,     Dedicated native and sacred plant gardens onsite     Future collaborations with local tribes on restoration efforts	Continue to build lasting partnerships with local indigenous groups both in and beyond the park planning stage
Community Installations and Programming	Create historical, cultural, and environmental installations or programs to provide interactive educational opportunities	Continue to seek out and support opportunities that will create meaningful and relevant programming and events



#### • Activities have included:

- Developing best practices for engagement through partnerships with Mujeres de la Tierra, FoLAR, and Prevention Institute
- Attendance & Participation at Neighborhood Council meetings
- Indigenous community member outreach
- Unhoused community member outreach
- Collaboration with local on-the ground partners, e.g. Anahuak Soccer Club, Audubon at Debs Park, SELAH, and Educate Our Community
- Open & regular communication about soil contamination on the site & cleanup plans



The Nature SALT




### **Project Details**



- 3.4-acre portion of the 18-acre Bowtie Parcel
- Treat dry weather flows from a 2,775-acre drainage area across City of LA and Glendale
- Diverts flows from LACFCD Storm Drain and includes the following elements:
  - Debris Separating Baffle Box
  - Media Filter System
  - Constructed Wetland
  - Native Plantings
  - Walking paths
  - Educational Signage

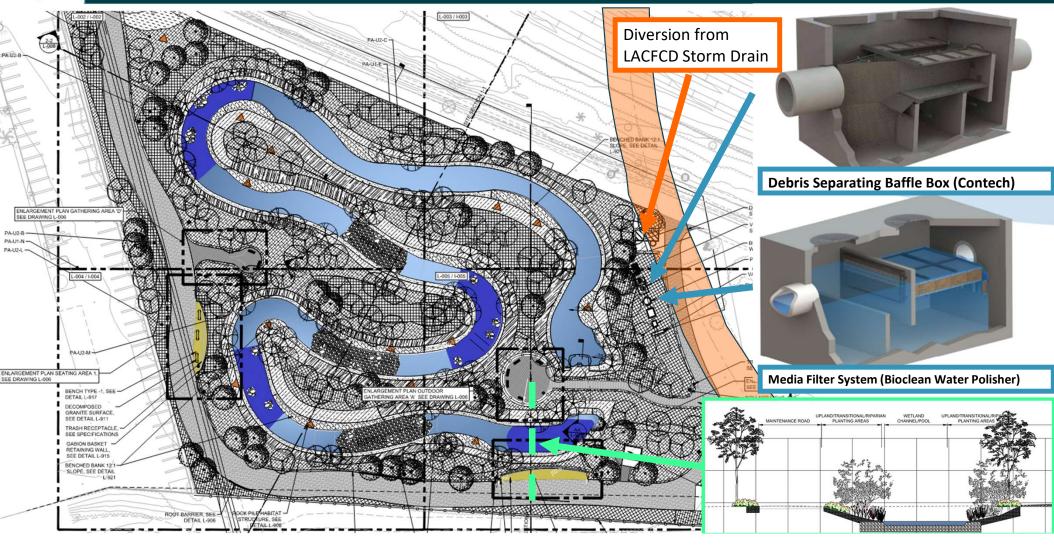


# Project Details



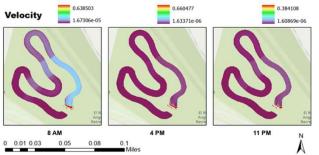


## Project Details







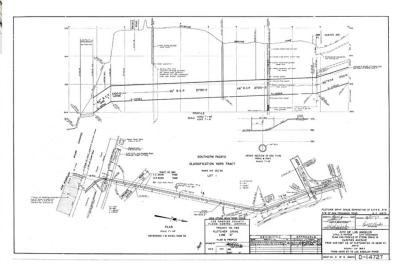






#### Completed Site Investigations

- Site Surveys
- Geotechnical Investigations
- Hydrologic Analysis
- Soil Sampling
- Utility Analysis





### Cost & Schedule

Phase	Description	Cost	<b>Completion Date</b>
Planning	Includes Feasibility Studies and Concept Designs and Planning Phase Community Outreach & Engagement	\$305,631.00	April 2022
Design	Includes Engineering Design Drawings, Permitting and Design Phase Community Outreach and Engagement	\$1,494,369.00	January 2024
Bid/Award	Includes Bid and Award Process (5% of Construction Costs)	\$450,000.00	May/June 2024
Construction	Includes Mobilization/Demobilization, Construction of Project Management, Escalation Costs, Unallocated Contingencies	\$9,000,000.00	January 2026
TOTAL		\$11,250,000.00	

30-year	<b>Life-Cycle Cost:</b> \$18,282,507.16
life-span	Annualized Cost: \$978,537.54

#### • Description of Annual Costs

- Landscape maintenance
- General site maintenance (e.g. trash, railings, paths, lighting, graffiti removal)
- Stormwater facility structures (e.g. debris, trash removal, sediment removal; replacement & inspection)
- Wetland pond (e.g. trash removal, sediment removal, inlet & outlet inspection)



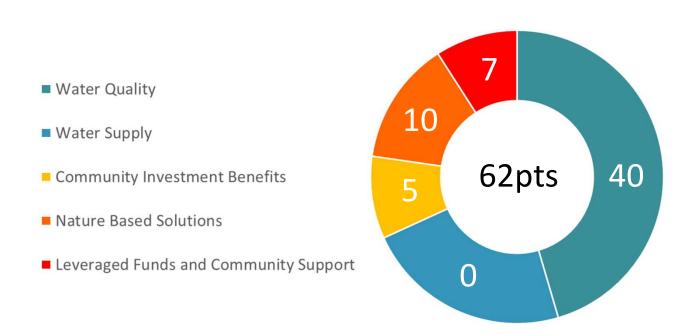
## Funding Request

Year	SCW Funding Requested	Phase	Efforts during Phase and Year
1	\$376,402.00	O&M	O&M for Project, 2025-2026
2	\$375,953.00	O&M	O&M for Project, 2026-2027
3	\$349,222.00	O&M	O&M for Project, 2027-2028 Project Management (Audits, Reporting)
4	\$356,933.00	0&M	O&M for Project (2028-2029)
5	\$375,280.00	O&M	O&M for Project (2029-2030) Project Management (Audits, Reporting)
TOTAL	\$1,833,790.00		

- Cost Share of \$844,307 (~31%) commitment received from TNC
- Total cost of O&M over 5 years: \$2,678,097 (including TNC commitment)



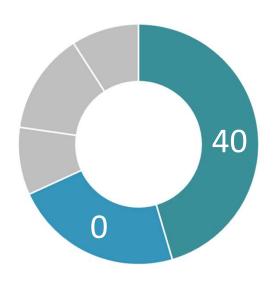
### Score as confirmed by the Scoring Committee



The Scoring
Committee confirmed
this score on
12/7/2023



### Water Quality & Water Supply Benefits

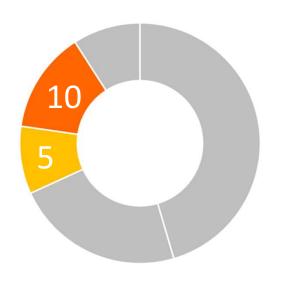


The Scoring
Committee confirmed
this score on
12/7/2023

- Primary mechanisms that achieve Water Quality Benefits claimed: Divert, Capture, Treat, Release/Reuse
- **Dry** Weather Project : 100% of Dry Weather Flows treated/capture and partial wet weather flows
- Tributary Area: 2,775-acres
- Divert and treat 7.5 million gallons (23 ac-ft) of dry weather flows annually
- Treated stormwater will be reused onsite for irrigation



### Community Investment Benefits and Nature Based Solutions



The Scoring
Committee confirmed
this score on
12/7/2023

#### Community Investment Benefits

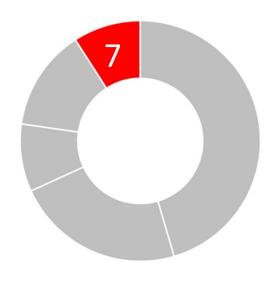
- create, enhance, or restore park space, habitat, or wetland space
- improve public access to waterways,
- enhance or create new recreational opportunities
- improve public health by reducing local heat island effect and increasing shade
- improve public health by increasing the number of trees and/or other.

#### Nature Based Solutions

 Project will implement use of native vegetation, creation and restoration of riparian habitat and the enhancement of site soils

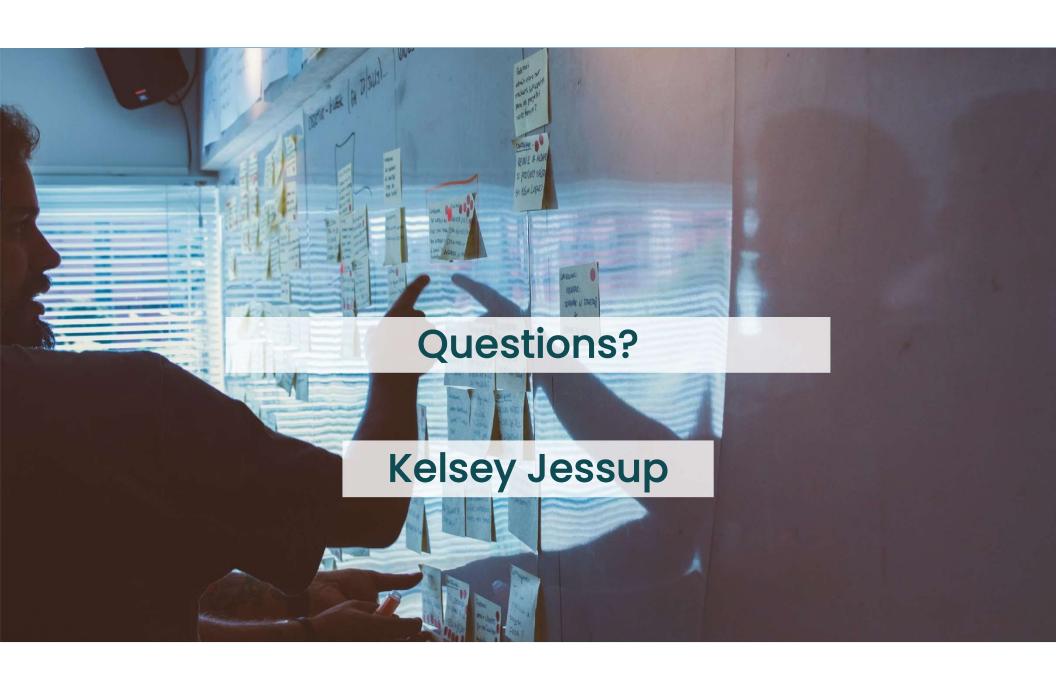


### Leveraging Funds and Community Support



The Scoring
Committee confirmed
this score on
12/7/2023

- Leveraging Funds
  - 31.53% funding matched (\$844,307) from the Nature Conservancy
- Community Support
  - Community support from
    - Neighborhood Councils (Elysian Valley Riverside, Atwater Village, Glassel Park)
    - Anahuak Youth Sports Association
    - · Friends of the Los Angeles River
    - Clockshop
    - Los Angeles River State Park Partners
    - Representative Adam B. Schiff, Senator Maria Elena Durazo, Supervisors Hilda L Solis and Sheila Kuehl
    - 100 Acre Partnership
  - The project has engaged the surrounding communities in a variety of ways
    - · working with community-based organizations to solicit community input
    - · forming partnerships with tribal members in the project area
    - attending Neighborhood Council meetings
    - engaging with legislative offices
    - partnering with organizations to provide educational opportunities regarding the project.





Infrastructure Program Fiscal Year 2024-2025

Upper Los Angeles River Watershed Area

Project Lead: City of Alhambra

David Dolphin, City of Alhambra Chris Carandang, Paradigm Environmental

Previously Awarded TRP - Yes

## **Project Overview**

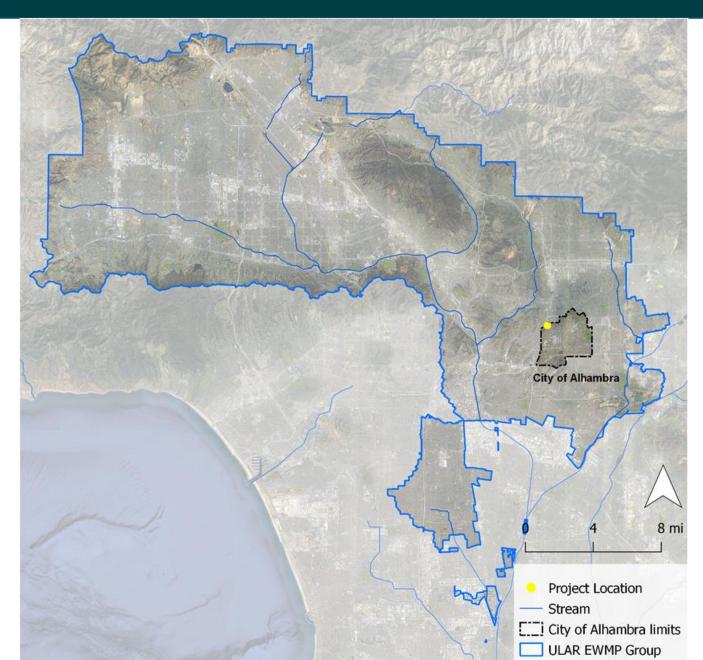
A sustainable stormwater streetscape project on Main Street near Fremont Avenue that will bring multiple benefits to the community.

- Primary Objective: Water Quality
- Secondary Objectives: Increased Greenery, Pedestrian Safety
- Project Status: Requesting Design & Construction
- Total Funding Requested: \$2,027,000





# Project Location





## **Project Location**





### Disadvantaged Community

#### Find Your Community:



Click any park on the map for park details. Or click the pin to turn it on, then click any location for half-mile data.

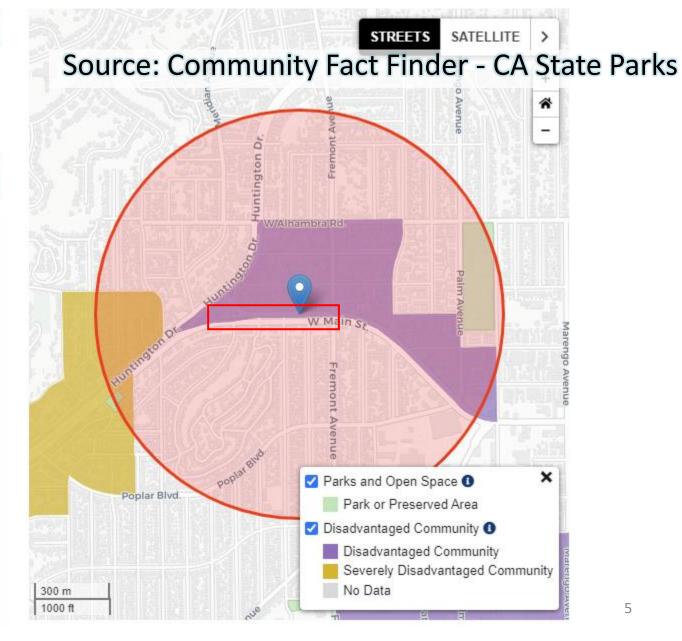
Or enter an address, city, or latitude, longitude, and then click the search button to get a report

900 fremont st alhambra

Search

#### Results for Alhambra (County: Los Angeles)

Latitude, Longitude	34.09533020,-118.15351725		
Total Population	9,624	0	
Youth Population	2,021	0	
Senior Population	1,120	0	
Median Household Income	\$73,433	0	
Per Capita Income	\$33,191	0	
People in Poverty	1,484	0	
Households Without Access to a Car	275	0	
Parks Total Area	12.13	0	
Parks per 1,000 People	1.26	0	





## Project Background

- Why was the Project Location selected?
  - Wide ROW that can support stormwater infrastructure with no adverse impact to parking, # of lanes, etc.
- How was the Project developed?
  - Identified in response to EWMP to meet City's stormwater regulations. Project was also included in the City's Stormwater Master Plan
- Which regional water management plan includes the proposed project?
  - 2021 ULAR EWMP
- Description of benefits to municipality/municipalities
  - Water quality improvement
- Description of benefits to Disadvantaged Communities
  - Increased greenery and pedestrian safety enhancements

# Partners

- Who are the implementation partners already identified?
  - California Natural Resources Agency through an Urban Greening Grant
- What communities or groups have expressed support for the project?
  - Active SGV, API Forward Movement
- Have you received a letter of concurrence from the municipality (if needed)
  - Project entirely within City of Alhambra, the project applicant
- Have you received a letter of concurrence from the Flood Control District (if needed)
  - Does not involve modifications to FCD infrastructure
- Have you yet engaged the appropriate vector control district about the project concept?
  - Reviewed and approved by the SGV Mosquito & Vector Control District














Hampden Terrace







# **Existing Conditions**





## Cost & Schedule

Phase	Description	Cost	Completion Date
Design	Design, geotechnical support, surveying, permit document and fees, project administration, and grant reporting	\$985,000	April 2025
Construction	Construction costs, construction inspector, construction testing, consultant support for bidding, construction, admin, closeout, and record drawings	\$4,047,000	April 2026
TOTAL		\$5,032,000	

O&M = \$21,000/yr 3-year Monitoring Period = \$130,000 50-year lifespan Total 50-year LCC = \$6,222,000



## Funding Request

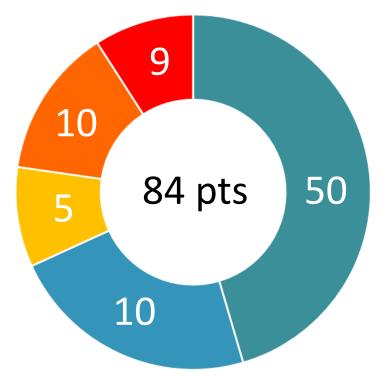
Year	SCW Funding Requested	Phase	Efforts during Phase and Year
1	\$985,000	Design	Design, geotechnical support, surveying, permit document and fees, project administration, and grant reporting
2	\$1,042,000	Construction	Construction costs, construction inspector, construction testing, consultant support for bidding, construction, admin, closeout, and record drawings
TOTAL REQUEST	\$2,027,000	40% Cost	

Leveraged Funding – \$3,005,040 from Urban Greening Grant (60% cost share)



## Score as confirmed by the Scoring Committee

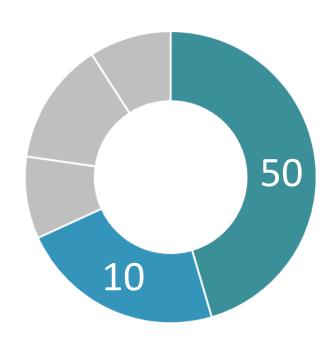




The Scoring Committee confirmed this score on 12/7/2023



### Water Quality & Water Supply Benefits



The Scoring Committee confirmed this score on 12/7/2023

- 17,500 sf of bioretention + 7 dry wells
- Wet Weather
- Drainage Area = 38 acres
- Physical Storage Capacity = 1.4 AF
- 24-Hour Capacity = 5.1 AF

#### **Water Quality**

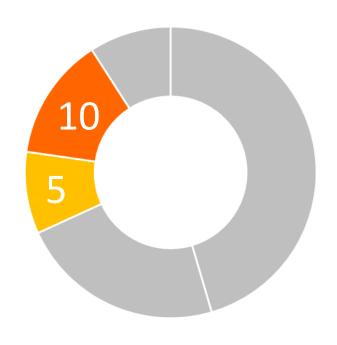
- A.1.1 Wet Weather Water Quality Cost Effectiveness
  - 5.1 AF/\$5.02 million = 1.01 AF/\$-million (20/20 pts)
- A.1.2 Wet Weather Water Quality Benefit
  - Primary Pollutant Reduction = 94% zinc (20/20 pts)
  - Secondary Pollutant Reduction = 100% trash (10/10 pts)

#### **Water Supply**

- Water Supply Use GW aquifer recharge
- B1. Water Supply Cost Effectiveness
  - \$243,022.38/18.7 AF = \$12,982/AF (6/13 pts)
- B2. Water Supply Benefit Magnitude
  - 18.7 AF/yr = (4/12 pts)



### Community Investment Benefits and Nature Based Solutions



The Scoring Committee confirmed this score on 12/7/2023

### Community Investment Benefits

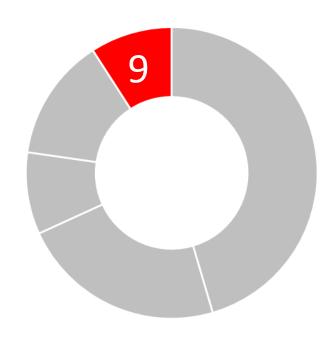
- 3 distinct Community Investments (5/10 pts)
  - Urban greening
  - Pedestrian safety enhancements
  - Beautify neighborhood & frontage of local businesses

#### Nature Based Solutions

- 17,500 sf of bioretention detains, slow, and filters stormwater through vegetation and soils, mimicking natural hydrology
- Utilizes natural materials such as soils and native vegetation (10/15 pts)



### Leveraging Funds and Community Support



The Scoring Committee confirmed this score on 12/7/2023

### Leveraging Funds

• 60% of project cost is leveraged funds through Urban Greening Grant (6/6 pts)

#### Community Support

- Workshop with community group API Forward Movement
- Letter of support from Active SGV
- Multiple outreach events conducted during feasibility study
  - Flyers and info booth at 2 nearby farmer's markets
  - Flyers and info booth at the City's Eco Fair
  - Presentation & public comment at City's Sustainability Commission public meeting
  - Surveyed community at onsite outreach event
- (3/4 pts)





Funding Program (Infrastructure Program)
Fiscal Year 2024-2025
Upper Los Angeles River SCW Watershed Area
County of Los Angeles
Felicia Yin and Kara Plourde
Previously Awarded TRP – No

## **Project Overview**

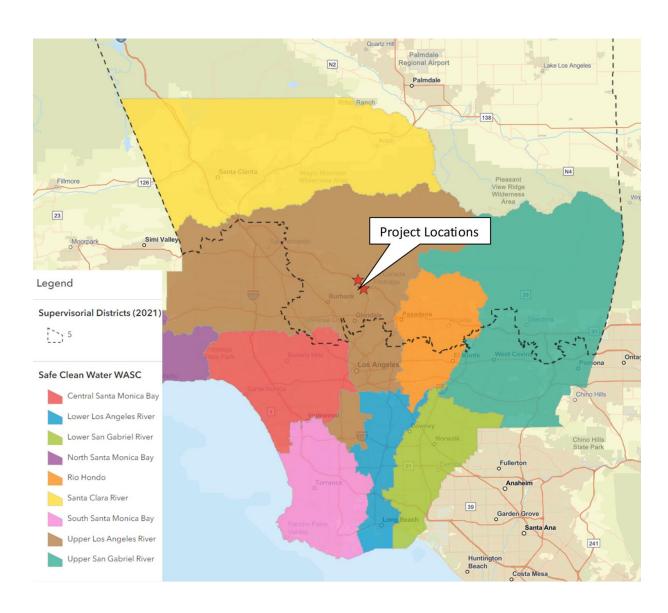
The Project will divert & capture stormwater runoff through the implementation of best management practices (BMPs) within road right of way

- Primary Objective: Water Quality
- Secondary Objectives: Water Supply, Community Investment, Nature-Based Solutions, Leverage Funding
- Project Status Funding request for Design and Construction Phase
- Total Funding Requested: \$2,000,000





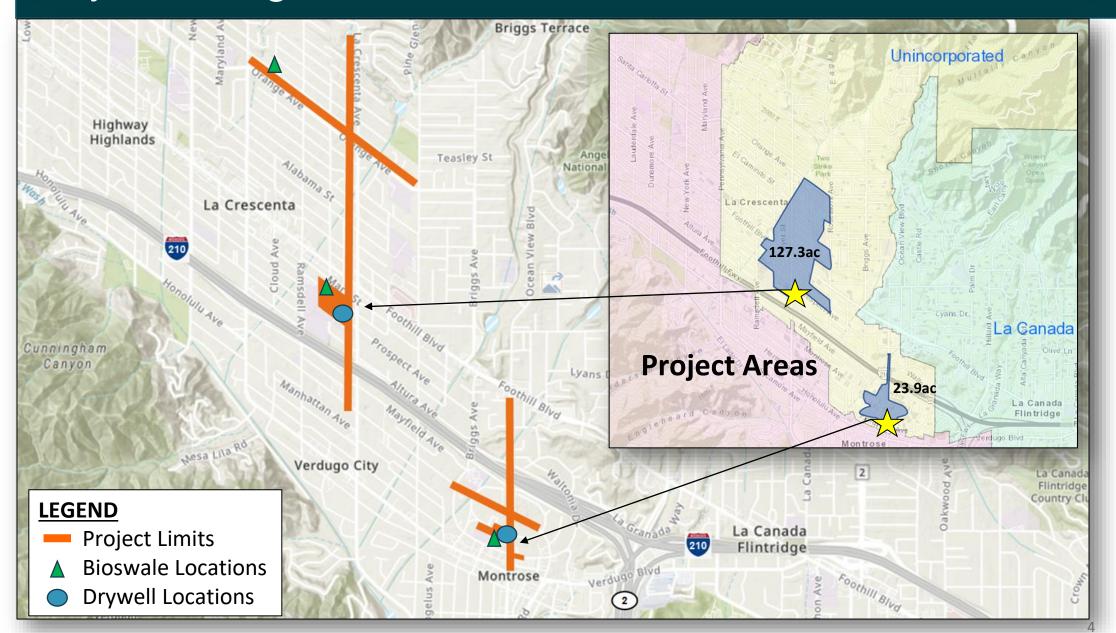
### **Project Location**



- Location: Upper Los Angeles River
- La Crescenta & Montrose Communities
- Tributary Area of 151.15 acres



## Project Background




# Partners

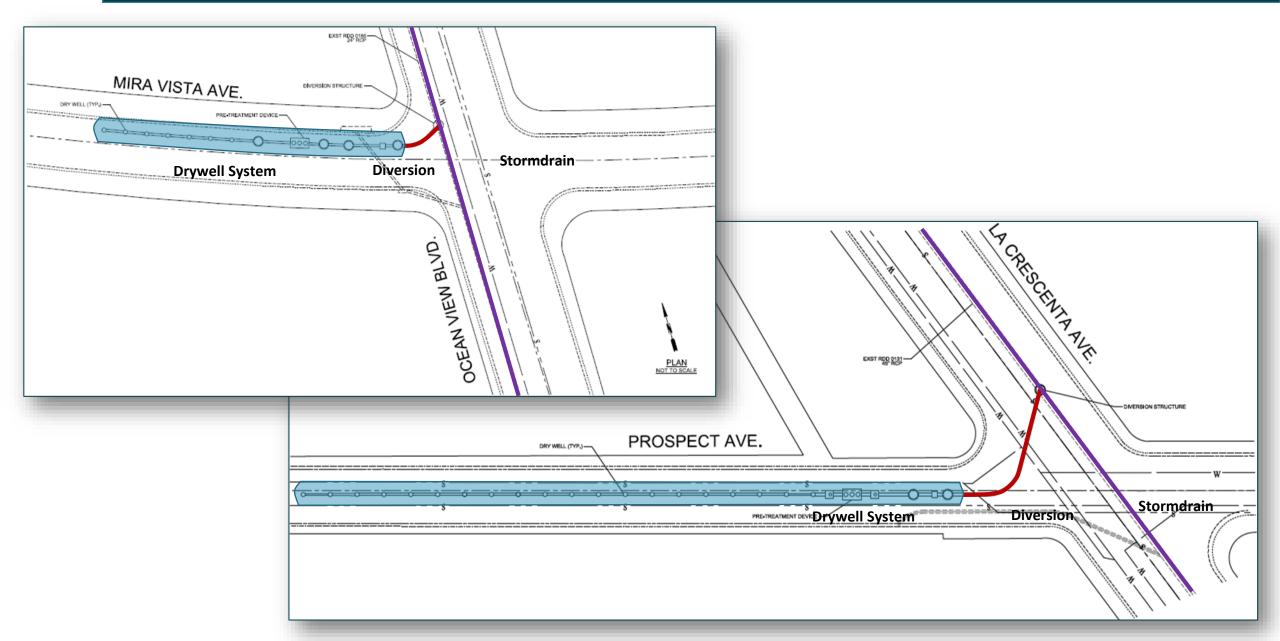
- Who are the implementation partners already identified? County of Los Angeles
- What communities or groups have expressed support for the project?
   Crescenta Valley Town Council and Tree People
- Have you received a letter of concurrence from the municipality (if needed) N/A
- Have you received a letter of concurrence from the Flood Control District (if needed) Yes
- Have you yet engaged the appropriate vector control district about the project concept? Not yet, will collaborate with local vector control districts or agencies to ensure best vector control practices are incorporated into project plans and operation and maintenance documents

Internal SCW Program Discussion

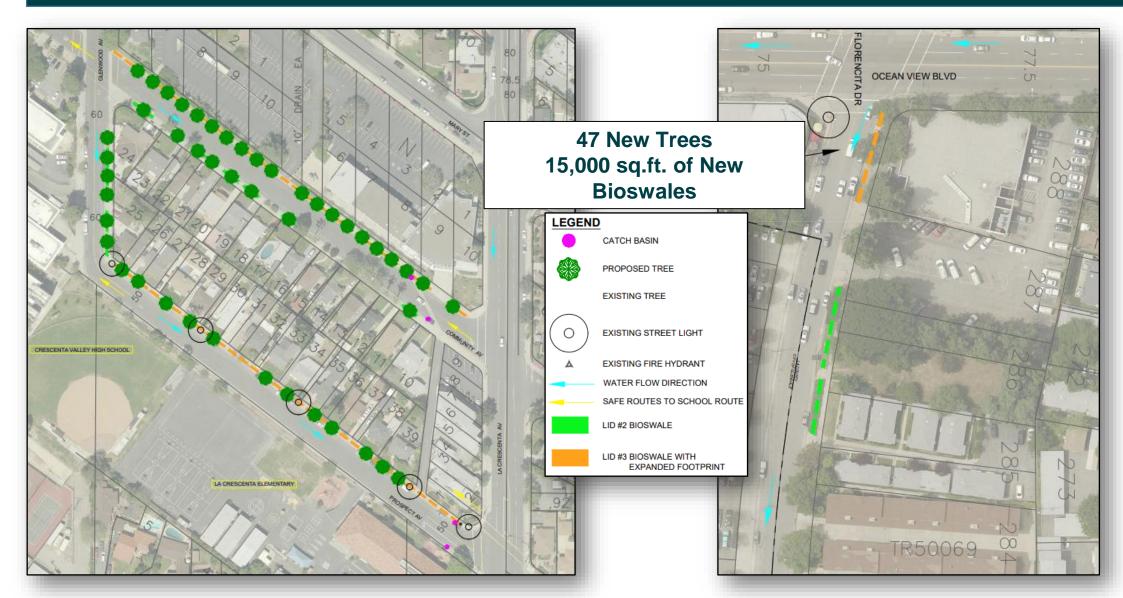














## Cost & Schedule

Phase	Description	Cost	Completion Date
Planning	Expenditures in Planning phase including geotechnical reports and hydrology reports	\$1,260,000	05/2023
Design	Preliminary engineering, PS&E for stormwater components	\$1,543,000	04/2025
Construction and construction engineering for stormwater components (including green street elements		\$8,830,000	12/2026
TOTAL		\$11,633,000	

• Annual operation and maintenance costs, which include the pre-treatment filtration unit, underground dry wells, and bioretention swales, estimate to around \$470,000. The project lifespan is 50 years.



## Funding Request

Year	SCW Funding Requested	Phase	Efforts during Phase and Year
1	\$500,000	Design	Project Design
2	\$750,000	Construction	Project Construction
3	\$750,000	Construction	Project Construction
TOTAL	\$2,000,000		

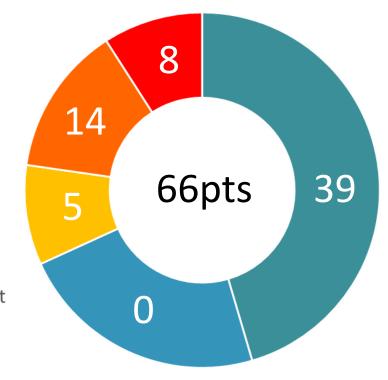
- Leveraged funding from
  - Prop 1 IRWMP \$1,000,000
  - SCW Municipal Funds \$4,750,000



## Score as confirmed by the Scoring Committee



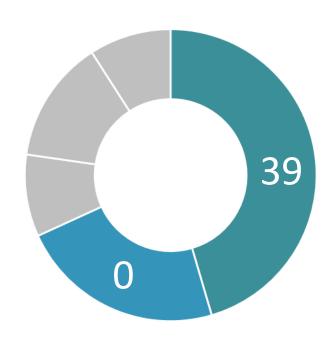
- Water Supply
- Community Investment Benefits
- Nature Based Solutions
- Leveraged Funds and Community Support



The Scoring Committee confirmed this score on 12/07/2023



### Water Quality & Water Supply Benefits



The Scoring
Committee confirmed
this score on
12/07/2023

### Water Quality Benefits

#### **14 Points**

- 7.57 acre-feet 24-hr capacity (85th percentile storm)
- 151 acre tributary area
- 0.8 (acre feet capacity / \$ Million)

#### 20 Points

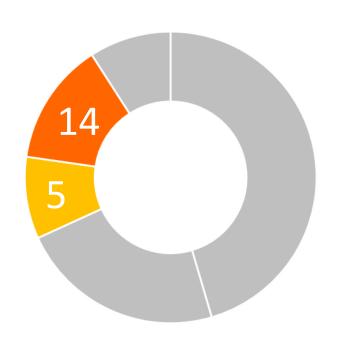
100% Trash reduction

#### **5 Points**

60.9% Zinc removal



### Community Investment Benefits and Nature Based Solutions



The Scoring
Committee confirmed
this score on
12/07/2023

### Nature-Based Solutions

#### **14 Points**

- 15,000 square feet of new bioswales
- 47 new trees
- Native and drought tolerant landscaping
- Reduction of impermeable area

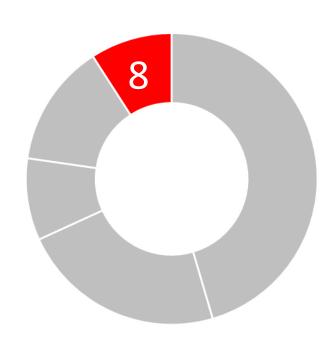
### Community Investment

#### 5 points

- Reduces heat local island effect and increase shade
- Create and enhance habitat with native vegetation
- Reduces localized flood risk



### Leveraging Funds and Community Support



The Scoring
Committee confirmed
this score on
12/07/2023

### Leveraging Funds

#### **6 Points**

- Prop 1 IRWMP grant funding awarded
  - \$1,000,000
- SCW Municipal funds
  - \$4,750,000

#### 2 Points

- Community Support
  - Crescenta Valley Town Council
  - TreePeople
- Community Outreach
  - Crescenta Valley Town Council Meetings
  - Community Meeting #1 (May 6th, 2021)
  - Community Meeting #2 (January 19th, 2023)
  - Community Meeting #3 (Design Phase, TBD)

