

Safe Clean Water Program


Watershed Coordinator Update

Santa Clara River Watershed Area November 16, 2023

Today -

- Oct/Nov update
- SCR SIP Project Updates
- Upcoming

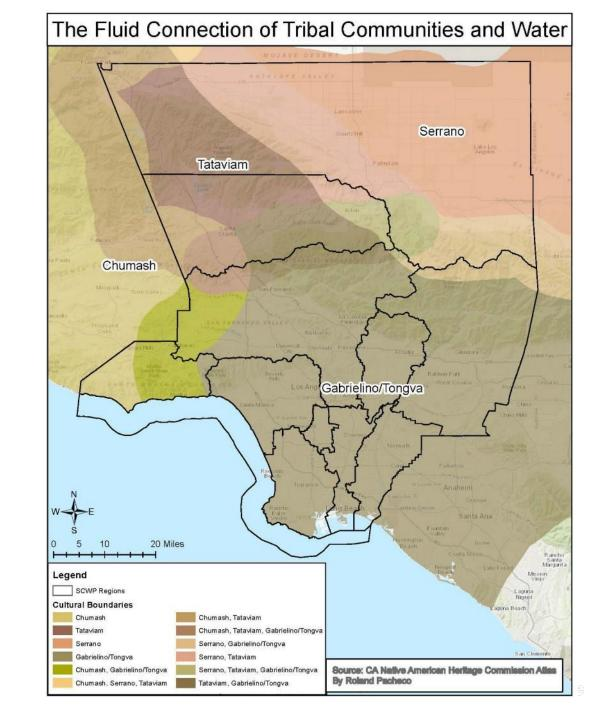




Land & Water Acknowledgement

The geographic area represented in the Santa Clara River Watershed Area is the unceded ancestral lands and waters of the Tataviam, Chumash, Serrano and Tongva people, the original stewards of this land. We honor their elders both past and present for their exemplary respect for Water.

Through our work, we seek to lift up the stories, culture and community of these California Native American Tribes, and all indigenous people living in the watershed.



Role: Project Guide

Acton Flooding Multi-benefit

Solutions

Tataviam Land Conservancy

Via Princess Park Design



Role: Project Guide


SCR SIP project updates -

- Via Princessa Project
- Newhall Park Infiltration
- Hasley Canyon Park
- Pico Canyon Park
- Jake Kuredjian Park
- Regional Pathogen Study



Role: Connector

- -Invasive Species Removal
- -SCV Eco Alliance
- -New Connections



Role: Educator

- Septic System Maintenance workshop
- SB552 Information Session
- AirTalk
- School Tour
- Mobile Display





By the Numbers - thru Quarter 2

- Engagement Meetings/Events: 24
- Education events:
- Total Meetings/events: 108
- Funder Meetings/Proposals: 6/2
- -People Engaged: 3,547 / 36,000

Upcoming -

Nov 17 - Schools & Stormwater Tour #2, Northridge MS Mar 9 - SCV Enviro Coalition Eco Film Festival

Calendar: www.redesign.la/scwpcalendar

Thank You





Questions? Discussion?

