

Safe Clean Water Program

Q4 Report: Watershed Coordinator

Santa Clara River Watershed Area May 18, 2023


Today -

-Highlights – Quarter 4 Year 2

-"Quarter 4" covers Feb 1 – April 26

-Upcoming

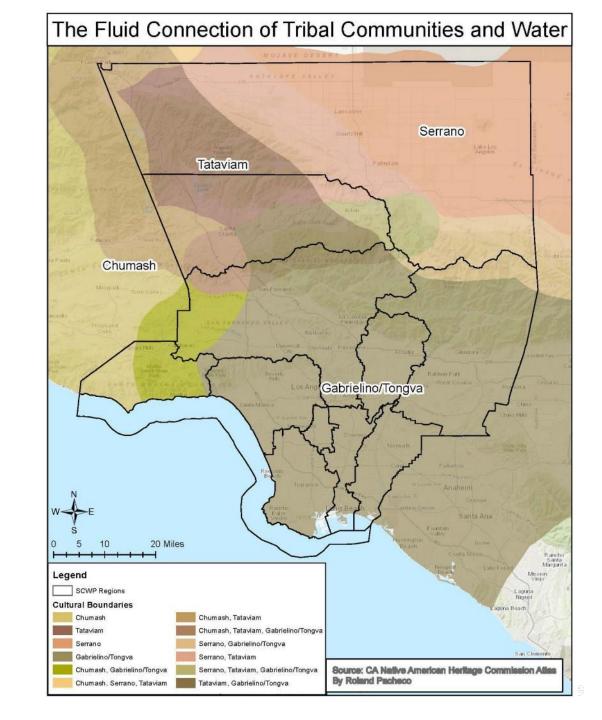




Land & Water Acknowledgement

The geographic area represented in the Santa Clara River Watershed Area is the unceded ancestral lands and waters of the Tataviam, Chumash, Serrano and Tongva people, the original stewards of this land. We honor their elders both past and present for their exemplary respect for Water.

Through our work, we seek to lift up the stories, culture and community of these California Native American Tribes, and all indigenous people living in the watershed.





- Project Guide
- -Connector
- -Educator



Los Angeles County Safe, Clean Water Program
Watershed Coordinator

Strategic Outreach and Engagement Plan 2022-2023



Prepared for

The Santa Clara River Watershed Area Steering Committee

by

TreePeople

(Approved July 7, 2022)


Role: Project Guide

- -Rural Water Supply Reliability
- -Small Water Systems
- -Acton Flooding Multi-benefit
 - Solutions



Role: Connector

- -Invasive Species Removal
- -Metrics & Monitoring Study
- -Watershed Coordinators




Role: Educator

- iLead Agua Dulce Charter School

- iHeart SoCal Radio

- WaterTalks C4 Tour

- WaterTalks River Restoration Tour



Quarter Four: By the Numbers

- -Meetings / Events: 29
- Hosted / co-hosted: 3
- Funding Proposals: 1
- -People Engaged: 1,070

Upcoming – Q1, CY3

- May 1 Acton Town Council presentation
- May 4 St. Francis Dam Site tour
- May 6 Private well and septic system maintenance workshop
- May 13 SCVWA Rio Vista Treatment Plant Tour
- May 25 Drinking Water Quality workshop
- May 27 Climate Change & Watershed Health tour
- June TBA Climate Change & Watershed Health webinar
- -Calendar: www.redesign.la/scwpcalendar

Thank You





Questions? Discussion?

