STRATEGIC OUTREACH AND ENGAGEMENT PLAN



Prepared for:

LOWER SAN GABRIEL RIVER WATERSHED AREA STEERING COMMITTEE

Prepared by: OhanaVets, Inc. 1040 Pacific Street, Suite E San Luis Obispo, CA 93401 (805) 285-5330

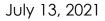


Table of Contents

1.	Introduction 1
2.	Watershed Area Description
	Physical Characteristics
	Social Characteristics
	SCWP Context
3.	Interested Party Mapping7
4.	Vision for Success & Evaluation10
	Vision Statement
	Mission10
	Goals11
	Evaluation11
5.	Strategies12
	Engage Stakeholders, Municipalities, and Community Groups15
	Solicit Input, Connect to Technical Assistance "TA" Opportunities16
	Ensure Diverse Perspectives are Shared with District/WASCS17
	Identify and Ensure Involvement of Members of Disadvantaged and Under- Represented Communities
	Identify Educational Programming About Watershed Management, Ecological and Community Issues
6.	Identify Collaborative Efforts21
Att	achment A – Self Inspection Checklist22
Att	achment B – Contact Tracking List24
Att	achment C – LSGR Region – Languages Spoken25



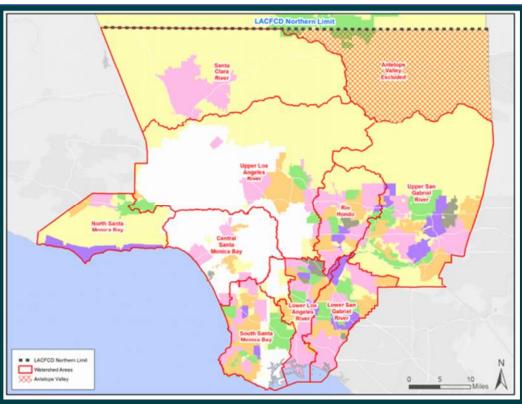




1. Introduction

Many may ask what is a watershed? In simple terms, it is an area of land with streams and rivers that drain into larger bodies of water such as rivers, lakes or even oceans. The land is in an upstream area that contributes and collects surface water runoff which then flows downstream. Looking at it in even closer yields the understanding that a large watershed is usually made up of many smaller watersheds.

Why are watersheds important? Watersheds are utilized to help manage surface water resources. They provide a more holistic management approach based on the concept that the watershed is the key geographic unit for managing surface water resources. This is because it uses all of the land area that could contribute runoff to a particular water resource. Watersheds are beneficial management tools because identified water quality concerns in the downstream, larger body of water can be mitigated by actions/projects within the watershed. It would be impossible to remove all of the pollution in the ocean/bay, but understanding the contributing watershed allows us to implement projects within that region that prevent the pollution from ever reaching the ocean in the first place. Management includes reduction of trash, bacteria, and other chemicals that can flow into our rivers and ocean. It also includes collection of water that can be used to infiltrate into the groundwater aquifer, and used for irrigation or other water uses that replace the need to use potable water. Basically, it addresses water quality, water supply, and flood management.





Lower San Gabriel River Draft Strategic Outreach and Engagement Plan

Los Angeles County has several large watershed areas that ultimately drain into the Pacific Ocean through a series of creeks, channels and rivers. In order to manage our watersheds now and into the future, in 2018, county voters approved Measure W, also known as the Safe Clean Water Program "SCWP" which provides much needed funding for the purposes of capturing water runoff during wet and dry years, reducing the levels of contamination into bodies of water, increasing number of nature-based the enhancements along the river watershed areas and addressing local community needs including and especially disadvantaged communities.



By modernizing our 100-yearold water system, we can better protect public health and our environment. and maximize a cleaner, locally controlled water supply

Lower San Gabriel River Draft Strategic Outreach and Engagement Plan

This plan focuses on one of those watershed areas, namely the Lower San Gabriel River Watershed Area. The watershed area drains to the Pacific Ocean via the San Gabriel River and includes Coyote Creek and a downstream portion of the San Gabriel River. Municipalities that fall within the boundaries of this Watershed Area include: Long Beach, Lakewood, Paramount, Bellflower, Cerritos, Artesia, La Mirada, Norwalk, Downey, Santa Fe Springs, Whittier, Pico Rivera, La Habra Heights, Signal Hill, and Los Angeles County.



The purpose of this Strategic Outreach and Engagement Plan "SOEP" is to engage communities, coordinate funding opportunities, help develop project concepts, identify and educate stakeholders, develop relationships with residents, and businesses, and ultimately create more involvement in the SCWP and more specifically, the Lower San Gabriel River "LSGR" Watershed Area Steering Committee "WASC". The creation and implementation of the SOEP relies heavily on input and feedback from WASC members and stakeholders to ensure efficient and effective methods are used to maximize success. To that end, this Plan will be reviewed and updated on an annual basis to ensure that new and great ideas are incorporated from growing interactions and involvement of citizens, communities, neighboring watershed groups and everyone who relies on having clean water now and for future generations.





Section 2 Watershed Area Description

2. Watershed Area Description

Physical Characteristics

The Lower San Gabriel River "LSGR" watershed represents the lower portion of the San Gabriel River. The entire San Gabriel River extends about 58 miles in total beginning at the West Fork and East Fork in the San Gabriel Mountains and ends at the Pacific Ocean. The Upper and Lower San Gabriel River Watersheds are separated by the Whittier Narrows. For purposes of this Plan, the Lower San Gabriel River is approximately 20 miles and includes the Coyote Creek Tributary as well as the Los Cerritos Channel wetlands system which is just upstream of its mouth at the Pacific Ocean.

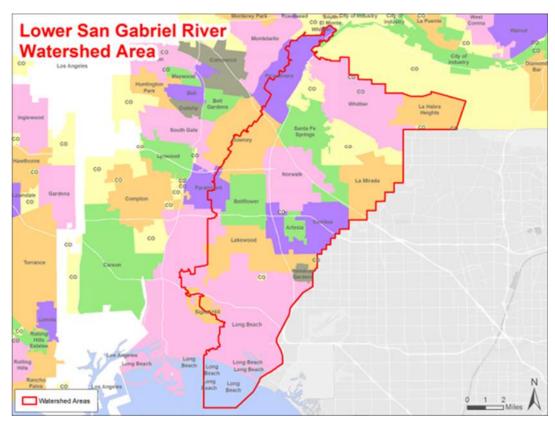
The LSGR watershed is in the Gateway Region of Los Angeles County and includes 15 municipalities and unincorporated areas of Los Angeles County. Those cities include in whole or in part:

- Artesia
- Bellflower
- Cerritos
- Downey
- Hawaiian

Gardens

- La Habra Heights
- La Mirada
- Lakewood
- Long Beach
- Norwalk
- Paramount

- Pico Rivera
- Santa Fe Springs
- Signal Hill
- Whittier
- Unincorporated Los Angeles County

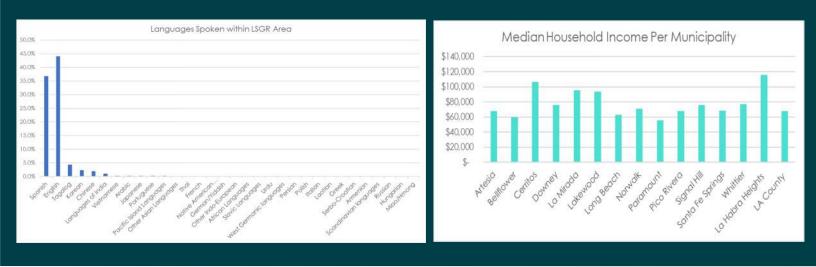




Social Characteristics

The LSGR Watershed boundaries host a wide variety of demographics. To manage that, a demographics report was generated for each city showing population, age groups, per capita income, median household income, education, employment industries, race and ethnic diversity, ancestry and language spoken.

During the research, it was discovered that each city has a distinct socio-economic characteristic from a neighboring city. The racial diversity, educational backgrounds, and income levels are also different. The data compiled will be used to generate area-specific and age-specific engagement activities and outreach materials. The figures below are some examples of income and language demographics. Attachment C includes a spreadsheet for the various languages spoken per municipality.



The top three languages spoken on average within the LSGR as a whole are Spanish (36.9%), English (44.2%) and Tagalog (4.5%). The pie chart shows an example of the type of information collected by city. This correlates with the demographic data we found for Race or Ethnic Backgrounds where the highest average is 55.2% for Hispanic or Latino of any race.

The social and language differences will allow better targeting of language qualified interpreters when engaging the public during any future planned meetings or presentations.



SCWP Context

The LSGR Watershed Area represents one of the nine watershed areas in the SCWP. Table 2.1 shows an estimated revenue amount for the Regional Program per watershed area as of 2020-2021. The Regional Program includes funding for regional projects, technical resource planning, and scientific studies.

The LSGR WASC encompasses two distinct watershed groups previously identified by the Los Angeles Regional Water Quality Control Board.

Table 2.1	
2020-2021 Regional Funds	Per WASC
Central Santa Monica Bay	\$ 17.42 M
Lower Los Angeles River	\$ 12.72 M
Lower San Gabriel River	\$16.56 M
North Santa Monica Bay	\$ 1.83 M
Rio Hondo	\$ 11.49 M
Santa Clara River	\$ 5.87 M
South Santa Monica Bay	\$ 17.58 M
Upper Los Angeles River	\$ 38.44 M
Upper San Gabriel River	\$ 18.78 M
REGIONAL PROGRAM TOTAL	\$140.6 M

They are the Los Cerritos Channel and the LSGR group. Both groups have completed their Watershed Management Plans "WMPs" and are working under the MS4 Permit towards compliance. Both watershed groups have completed several regional projects and have several feasibility studies planned for additional priority projects. Some of those projects have been funded with a variety of grant programs, funding partners including Caltrans and municipal funds from the SCWP.

Table 2.2 2020-2021 Municipal Progra	am l	Estima	es
Artesia	\$	0.21	Μ
Bellflower	\$	0.83	Μ
Cerritos	\$	0.94	Μ
Downey	\$	1.44	Μ
La Habra Heights	\$	0.17	Μ
La Mirada	\$	0.92	Μ
Lakewood	\$	1.10	Μ
Long Beach	\$	4.60	Μ
Norwalk	\$	1.09	Μ
Paramount	\$	0.65	Μ
Pico Rivera	\$	0.90	Μ
Santa Fe Springs	\$	1.45	Μ
Signal Hill	\$	0.28	Μ
Whittier	\$	1.21	М

Funds from the SCWP Municipal Program can also contribute to regional program funding. Table 2.2 details the estimated revenue for each entity as of 2020-2021.

The programmed amounts shown are important for several reasons. First, funding available through the SCWP Regional and Municipal Programs are not sufficient to meet the needs for the LSGR watershed area. Thus, the role of the WC is to facilitate engagement, outreach, and help develop project concepts with potential multi-benefits, and identify partners other projects and funding opportunities to augment SCWP funding to the

extent possible, such as County Measures A, M and R, Proposition 68 and future state bonds (IRWMP/DWR, Parks, RMC, WCB, CNRA, SCC). Once this Plan is approved by the LSGR WASC, the main portion of the work will begin. Part of that effort will be to work with physics-based information, community-based data, neighboring WASC Watershed Coordinators, in this case the Lower Los Angeles River WASC and the Upper San Gabriel River WASC and with all of the WASC Watershed Coordinators in general. Great ideas can turn into amazing small-, medium-, and large-scale projects with input and involvement.





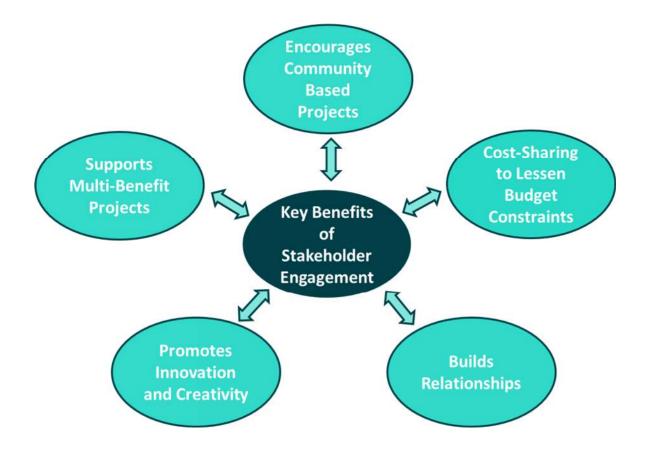




3. Interested Party Mapping

An essential part of engagement and outreach is to identify stakeholders and interested parties. Starting with the community-at-large, they are identified as residents, businesses, elected officials, municipal representatives, disadvantaged and under-represented communities, property owners, water providers, etc. Being able to reach these communities in an effective and efficient way requires a deliberate and organized approach.

The first step for successful outreach and engagement is to build a broad range of contacts. To start, WASC Members were interviewed to facilitate the beginning of this process. Their localized knowledge of community groups, events, and interested parties were instrumental to this task. Thus, in May/June of 2021, 15 interviews took place with the WC team (See Table 3.1). Following a pre-set list of questions led to the identification of a first tier of potential stakeholders. It is the hope that this first level of contacts will lead to additional stakeholder contacts throughout the LSGR watershed area.





Lower San Gabriel River Draft Strategic Outreach and Engagement Plan

Tab	le 3.1 – LSGR WAS	C Member Inter	views with Wate	ershed Coordinate	ors
Member Type	Member	Affiliation	Alternate	Alt-Affiliation	Interview Status
Agency	Julian Juarez	LACFCD	Ramy Gindi	LACFCD	5/10/21 C
Agency	Agency Alex Rojas		Jeremy Melendez	CBMWD	5/11/21 C
Agency	Diane Gatza	WRDSC	Lyndsey Bloxom	WRDSC	5/17/21 C
Agency	Kristen Ruffell	LAC Sanitation	Mike Sullivan	LAC Sanitation	5/6/21 C
Agency	Stephen Scott	Long Beach Parks/Rec/ Marine	Nancy Villaseñor	Long Beach Parks/Rec/ Marine	6/2/21 C
Community Stakeholder	Dan Knapp	Conservation Corps of Long Beach	Irene Lopez- Muro	Conservation Corps of Long Beach	5/16/21 C
Community Stakeholder	Adam Galia	Resident	Thalia Campos	Ctr for Asian Americans United for Self Empowerment	5/11/21 C
Community Stakeholder	Mark Stanley	RMC	Joseph Gonzalez	RMC	5/5/21 C
Community Stakeholder	Gabrielle Weeks	Long Beach Coalition for a Safe Environment			7/9/21 C
Municipal Members	Mike O'Grady	Cerritos	Rebecca Scott	Cerritos	5/26/21 C
Municipal Members	Delfino Consunji	Downey	Dan Mueller	Downey	5/17/21 C
Municipal Members	Lisa Ann Rapp	Lakewood	Konya Vivanti	Lakewood	5/18/21 C
Municipal Members	Melissa You	Long Beach	Wataru Kumagai	Long Beach	6/2/21 C
Municipal Members	Bernie Iniguez	City of Bellflower	Glen Kau	City of Norwalk	5/19/21 C
Municipal Members	Noe Negrete	Santa Fe Springs	Marlin Munoz	La Mirada	5/13/21 C
Municipal Members	Vicki Smith	Whittier	Kyle Cason	Whittier	5/13/21 C

Interviewees - Highlighted names

C – Completed Interviews



The results of those conversations have identified the following potential interested parties:

- Amigos de los Rios
- Friends of the San Gabriel River
- Los Cerritos Wetlands Stewardship
- Los Cerritos Wetlands Authority
- Los Cerritos Wetlands Land Trust
- Los Angeles Neighborhood Initiative
- Lot to Spot
- River in Action
- LA County Bike Coalition
- California State University Long Beach
- Cerritos College
- California Greenworks
- Watershed Council of Health
- Tree People
- Long Beach Conservation Corps
- Heal the Bay

- Campfire LA
- Central Basin MWD Purveyors
 Monthly Workshop
- Korean Community Services
- Gateway Water Management
 Authority
- Gateway Cities Council of Governments
- ABC Unified School District and Campuses
- Chambers of Commerce Service
 Clubs
- Water Education for Latino Leaders "WELL"
- Watershed Conservation Authority (WCA)

In addition to contacting potential stakeholders, a list of potential events was also collected. Once COVID-19 restrictions are completely lifted and in-person events are once again safe, several community events will be attended by the WC. Depending on the event, a booth with educational information will be setup and/or an inter-active trailer called "Clear Water Vision" will be staged for hands-on and live presentations regarding stormwater.

Per the scope of work, we will provide outreach at four (4) events and participate in two (2) watershed-wide educational events. The following is a preliminary list of potential community events:

- Car Shows (several cities)
- Groundwater Festival by WRD at Albert Robles Center
- Summer Concert Series at various cities
- National Night Out Events at various cities
- Earth Day Events
- Earth Walk (Lakewood)
- Cultural Events in various cities
- Summer Street Festivals

- Farmer's Markets
- Arbor Day Tree Planting Festival
- Concerts in the Park El Dorado
- Santa Fe Springs Swap Meet





Section 4 Vision for Success & Evaluation

بن أ

4. Vision for Success & Evaluation

Vision Statement

Provide cleaner, safer and more reliable water for everyone in the Lower San Gabriel River Watershed Area as well as protect the environment

The Lower San Gabriel River Watershed Area SOEP will be utilized to engage communities and stakeholders, and to educate and support a safe clean water system that protects public health and the environment.

Mission

Voters passed Measure W in 2018 which enhances how we can create safe, clean water now and for future generations. Communities in the Lower San Gabriel River Watershed Area will now be empowered to:

• CAPTURE IT

Increase our yearly collection of rainwater to supply water for millions of people in L.A. County annually.

• CLEAN IT

Reduce the volume of trash before it reaches our beaches and coastal waters.

• MAKE IT SAFE

Help eliminate the toxins, fertilizers, bacteria, plastics, metals from our cars, and chemicals that flow into the ocean.

• MAKE IT FOR EVERYONE

Protect creeks and streams, build parks, liven up concrete landscapes, and create green space for our communities.



Goals

The goals of the Lower San Gabriel River Watershed Area mirror the goals of the larger Safe Clean Water Program. As such, the goals are to:

- Implement a new plan for L.A.'s water system to capture the billions of gallons of water we lose each year.
- Help protect our coastal waters and beaches from the trash and contaminants in stormwater that make people sick and threaten marine life.
- Modernize our 100-year-old water system infrastructure, using a combination of nature, science, and new technology.
- Help protect public health, ensuring safer, greener, healthier, and more livable spaces for all.
- Prepare our region for the effects of a changing climate including recurring cycles of drought, wildfire, and flooding.
- Require strict community oversight and independent auditing to ensure local monies raised stay local.

The goals are to increase the capture and storage of rainwater, clean our water by removing waste before it reaches our beaches and coastal areas, make it safe by removing chemicals and toxins, and to make it for everyone by creating green spaces vs concrete as well as protecting our creeks and streams.

Evaluation

To ensure success of the program it is important to measure and evaluate how the program is being implemented and how well it is meeting the established mission goals. The following strategies will be used to meet these goals and specific criteria established to measure success and includes a feedback process to continually improve the program for the future.





Section 5 Strategies

5. Strategies

Hearing from a mixture of diverse groups, organizations and agencies regarding potential projects they want to see happen in their communities will help ensure diverse perspectives are considered from the program. Effective engagement can facilitate shaping plans to better serve the needs of the community. This stems from having a solid strategic outreach and engagement plan.

The OhanaVets Team will first connect with members of the LSGR steering committee to get their input and inquire for their network of organizations and groups who we can interface with. Such an example is from a simple survey we conducted with members from the LSGR steering committee, we were recommended to participate in the Lakewood Equestrian Center Technical Advisory Committee Meeting where we then learned about a Master Plan that is under development for the Equestrian Center that is located adjacent to the San Gabriel River. Since this group had involved technical experts to assist with the development of the center, we were able to learn about the project footprint and proposed facilities, and what type of measures were being considered to help eliminate the fertilizers, bacteria and other toxics from entering into waterbody.

If a group or organization finds themselves with an idea but in need of technical assistance, OhanaVets Team can collaborate with them and also connect them with other recommended technical experts, and also aligned not only with the goals and visions of the SCWP, but also potentially other programs as well.

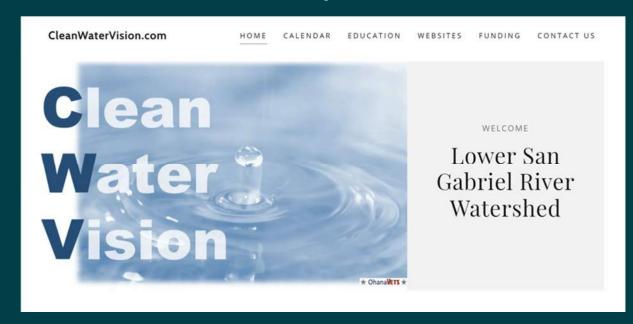
From there, we will update the LSGR map to displays the location of the various types of projects. The project identifiers will not only show where the project is located in the LSGR area and if it's in a Disadvantaged community, but it will also be categorized in such a way so that it's easy to determine the type of project it is, the status, project costs, Best Management Practice types, and estimated capture area.

As the Watershed Coordinator "WC" for the LSGR Watershed Area, our team will build a notification list of WASC members, City representatives, and other community stakeholders and representatives that can be added to this strategic notification list. In addition, key contacts of other area WCs can be shared to coordinate efforts across area boundaries. Example would be upstream projects, etc.



Information Portal – Clean Water Vision

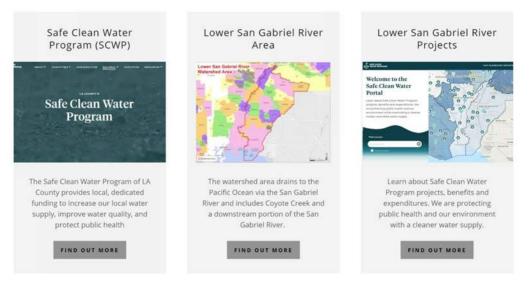
OhanaVets' Clean Water Vision web site Home Page (<u>CleanWaterVision.com</u>) has been set up to accommodate specific Lower San Gabriel River Watershed information and to work in concert with the Safe Clean Water Programs web site.



Our site does not duplicate information, but rather provides the links to the following information:

- Safe Clean Water Program (SCWP) Home Page
- Lower San Gabriel River Watershed Area of the SCWP
- Lower San Gabriel River Watershed Area list of approved projects







The main purpose of the Clean Water Vision website is to provide the Stakeholders and Community a direct line of communication with us regarding specific questions, comments, and input on the program.

CleanWaterVision	.com Home Calend	AR EDUCATION WEBSITES FUNDING	CONTACT US
TO SUBMIT COMMEN	TS FOR THE NEXT LSGR MEETING		
CC Phone par encouraged to request to mak	Download Online omment Card ticipants and the public are a submit public comments (or a e a public comment) prior to the use use the Comment Card for instructions.	Step 2: Submit Pul Comments All public comments will become official record. To review the guidance documer more information, visit www.SafeCleanWaterLA.c	e part of the nts and for erg
FOR FEEDBACK ON T	HIS WEBSITE ONLY Send us a Name*	message!	
	Email*		
	Message		
	SE	ND	
Note: Comme		agle Privacy Policy and Terms of Service apply. ASC meetings during the public comme	ent period.
	CLEANWA	TERVISION	
COPVRIGHT © 2021 CLEANW	ATERVISION - ALL RIGHTS RESERVED.		POWERED BY GODADDY

As the website continues to be developed, it will include a form to submit public comments which will be submitted to the WASC and become a part of the public record. Additionally, visitors to the website will be able to subscribe to email blasts, notices, etc. The LSGR WASC's Facebook page will also have a link to the website to help grow the stakeholder email subscription list and to increase opportunities for input.

Our Contact tab allows individual to send us messages that will be collected and presented at WASC meetings during the public comment period. Based on the WASC receipt of such messages and discussion from the committee, direction can be provided to Watershed Coordinators on the actions to take and necessary follow up.



Engage Stakeholders, Municipalities, and Community Groups









Vision/Evaluation Criteria:

Increase visibility of the LSGR WASC to increase attendance and involvement at SCWP and WASC meetings

- Potential stakeholders identified in the Interested Parties Mapping will be contacted and a growing database of contacts will be developed.
- Virtual flyers may be created to invite attendance for in-person and/or virtual meetings (minimum of two in the first year).
- Virtual Storybooks may be created and shared with Stakeholders.
- A Facebook Group Page and a Twitter Account will be created. Interested Parties will be asked to "Like" the page and "Share" it to broaden the viewership.
- A dedicated LSGR WASC website will be created that includes up-to-date information regarding community events, SCWP Meetings, involvement opportunities, calendar of events, links to the SCWP website and project portal.
- Community and school events will be scheduled or utilized to distribute flyers, meet individuals, provide educational opportunities, and establish relationships. **See Potential Community Events List **
- Surveys (on-line and printed) will be used to gauge interest in local community needs (multi-lingual as necessary to specific community) with information on how to get involved with SCWP and LSGR.



Solicit Input, Connect to Technical Assistance "TA" Opportunities

Vision/Evaluation Criteria:

Identify preliminary project concepts that are candidates for Technical Assistance and meet the goals of the SCWP.

- Attend organization workshops and meetings and give presentations/information about SCWP and how to get involved; solicit ideas for project concepts.
- Create and host a technical advisory committee made up of NGOs and other technical experts to convene quarterly to offer conceptual ideas in communities.
- Speak with municipal staff members to help identify blighted or vacant parcels.
- Attend community events with flyers, booth, water experience/education trailer, etc.






Ensure Diverse Perspectives are Shared with District/WASCS

Vision/Evaluation Criteria:

Increase visibility and involvement of local communities that represent diverse socioeconomic and race perspectives and include those in project concepts, project design and reports to the LSGR WASC, other WASC WCs and the District.

- Attend wide variety of events including small and informal events that offer opportunities for one-on-one conversations.
- Interview individuals that are well-connected in communities to solicit names of local leaders that can help facilitate the need for more inclusion and involvement.
- Host area-specific, inter-active in-person and virtual workshops
- Attend events with the Clear Water Vision Inter-Active Stormwater Pollution/Treatment Trailer.
- Website and Social Media
- Door to door canvassing with leave behind literature that invites interest and participation.





Identify and Ensure Involvement of Members of Disadvantaged and Under-Represented Communities

Vision/Evaluation Criteria:

Address the goals of the SCWP by soliciting ideas and needs, offering technical assistance to Disadvantaged Communities and underrepresented areas and facilitating their involvement in the SCWP.

- Solicit input from community leaders, municipal leaders to identify areas and communities that should be engaged in the SCWP.
- Use statistical data to identify known areas.
- Identify physical or other barriers that prevent more involvement.
- Attend community events and speak with the general public about local areas.
- Inter-active planning and conceptual designing workshops.
- Coordinate efforts and data with the Greater LA IRWM Disadvantaged Community Involvement Program "DACIP".



Identify Educational Programming About Watershed Management, Ecological and Community Issues

Vision/Evaluation Criteria:

Inform the SCWP, the LSGR WASC and interested parties about local and regional perspectives and needs and develop an effective educational program that will align with those perspectives.



- Consistent reporting of collected information and submittal to the District, other WCs, and to the WASC.
- Facilitate inter-active, educational opportunities at schools, workshops, events, etc.
- Attend/participate in LSGR WASC Meetings
- Attend Regional Oversight Committee (ROC) meetings
- Coordinate with other WCs





Summary Information & Measurement of Success

The interested parties will be contacted on a bi-annual basis to engage by providing support and receive feedback on watershed projects, funding opportunities, and community educational opportunities or meetings.

SAFE CLEAN WATER	LSGR – Summary
S	trategic Outreach & Engagement Plan
S	ummary Information:
	✓ Guidance Document – Gets us Started
	Living Document – Ongoing Additions & Lessons Learned
	 Collaborate with Other Watersheds – Share good Ideas/Information/Format
	Input from Stakeholders & Communities
	✓ Annual Checklist & WASC Review
	✓ Update SOEP Annually over 5-year program
and the	
★ Ohana	ÆTS 🛪







Section 6 Identify Collaborative Efforts

6. Identify Collaborative Efforts

The work of the LSGR WASC will be shared by the WC with other WCs in the SCWP. This will go above and beyond the requirements of the SCWP. On-going dialogue and coordination is a must to reduce the potential of over-burdening stakeholders with similar or different information. Currently, the DACIP is conducting outreach and will help to identify water supply and/or water quality projects that are in Disadvantaged Communities. The SCWP will coordinate their outreach in the LSGR IRWM sub-region.

In addition, the LSGR WASC WC will meet regularly with neighboring WCs to ensure maximum benefit and consistency. The exhibit below identifies the four neighboring watershed area we will be working closely with.



Agencies within and surrounding the Lower San Gabriel River footprint will be contacted and engaged as part of our collaboration effort. The list of Agencies is included in **Section 3 – Interested Party Mapping.**







Attachment A Self Inspection Checklist

Attachment A – Self Inspection Checklist

LSGR SOEP – ANNUAL SELF INSPECTION CHECKLIST

1.	Engage Stakeholders, municipalities, community groups.	Yes	No	N/A	Remarks
1.	Have WASC board members in the watershed been identified, added to contact tracking list, and contacted for feedback at least bi-annually?				
2.	Has a list of additional (non-WASC) watershed stakeholders been identified, added to the contact tracking list, and contacted for feedback at least bi- annually?				
3.	Are there tribal governments or indigenous leaders that need to be engaged directly by the Flood Control District or County?				
4.	Have the school districts within the watershed been contacted for possible inclusion on the contact tracking list?				
5.	Have efforts to reach marginalized or overlooked community groups been attempted. List efforts in Remarks.				
2	Solicit input, connect to technical assistance (TA)	Yes	No	N/A	Remarks
	opportunities.				
1.	• • • • • • • • •				
1.	opportunities. Have technical assistance (TA) providers been identified				
1.	opportunities. Have technical assistance (TA) providers been identified and contacted?				
1. 2. 3.	opportunities. Have technical assistance (TA) providers been identified and contacted? Have current projects been reviewed by (TA) providers? Has a communication channel between TA providers				
1. 2. 3.	 opportunities. Have technical assistance (TA) providers been identified and contacted? Have current projects been reviewed by (TA) providers? Has a communication channel between TA providers and WASC members been established? Has a feedback system been implemented to allow the watershed community to provide feedback to the 				



3.	Ensure diverse perspectives are shared with the District and WASCs.	Yes	No	N/A	Remarks
4.	Identify and ensure the involvement of members of disadvantaged and underrepresented communities.	Yes	No	N/A	Remarks
5.	Identify educational programming about watershed management, ecological and community issues.	Yes	No	N/A	Remarks







Attachment B Contact Tracking List

Report Date 5/26/21

Attachment B – Contact Tracking List

* Ohana VETS *

			Contact		
Organization Type	Organization	Point of Contact	Date	Status	Notes
Agency	LA METRO	John Doe	5/1/21	CURRENT	
Municipality	City of XXXX	Jane Smith	1/1/21	SCHEDULE	
Community Stakeholder	WASC Member	Bill Jones	11/1/20	OVERDUE	
Community Stakeholder	WASC Member	Bill Jones	5/1/21	CURRENT	
Community Stakeholder	WASC Member	Bill Jones	5/1/21	CURRENT	
Community Stakeholder	WASC Member	Bill Jones	5/1/21	CURRENT	
Community Stakeholder	WASC Member	Bill Jones	5/1/21	CURRENT	
Community Stakeholder	WASC Member	Bill Jones	5/1/21	CURRENT	
Community Stakeholder	WASC Member	Bill Jones	5/1/21	CURRENT	
Community Stakeholder	WASC Member	Bill Jones	5/1/21	CURRENT	
Community Stakeholder	WASC Member	Bill Jones	5/1/21	CURRENT	
Community Stakeholder	WASC Member	Bill Jones	5/1/21	CURRENT	
Community Stakeholder	WASC Member	Bill Jones	5/1/21	CURRENT	
Community Stakeholder	WASC Member	Bill Jones	5/1/21	CURRENT	
Community Stakeholder	WASC Member	Bill Jones	5/1/21	CURRENT	
Community Stakeholder	WASC Member	Bill Jones	5/1/21	CURRENT	
Community Stakeholder	WASC Member	Bill Jones	5/1/21	CURRENT	
Community Stakeholder	WASC Member	Bill Jones	5/1/21	CURRENT	
Community Stakeholder	WASC Member	Bill Jones	5/1/21	CURRENT	
Community Stakeholder	WASC Member	Bill Jones	5/1/21	CURRENT	
Community Stakeholder	WASC Member	Bill Jones	5/1/21	CURRENT	
Community Stakeholder	WASC Member	Bill Jones	5/1/21	CURRENT	
Community Stakeholder	WASC Member	Bill Jones	5/1/21	CURRENT	
Community Stakeholder	WASC Member	Bill Jones	5/1/21	CURRENT	
Community Stakeholder	WASC Member	Bill Jones	5/1/21	CURRENT	
Community Stakeholder	WASC Member	Bill Jones	5/1/21	CURRENT	
Community Stakeholder	WASC Member	Bill Jones	5/1/21	CURRENT	
Community Stakeholder	WASC Member	Bill Jones	5/1/21	CURRENT	
Community Stakeholder	WASC Member	Bill Jones	5/1/21	CURRENT	
Community Stakeholder	WASC Member	Bill Jones	5/1/21	CURRENT	
Community Stakeholder	WASC Member	Bill Jones	5/1/21	CURRENT	
Community Stakeholder	WASC Member	Bill Jones	5/1/21	CURRENT	
Community Stakeholder	WASC Member	Bill Jones	5/1/21	CURRENT	



Lower San Gabriel River Draft Strategic Outreach and Engagement Plan







Attachment C LSGR Region – Languages Spoken

Attachment C – LSGR Region – Languages Spoken

LOWER SAN GABRIEL RIVER REGION - LANGUAGES SPOKEN																
								Mu	unicipaliti	es						
Languages	TOTAL AVERAGE	Artesia	Bellflower	Cerritos	Downey	La Mirada	Lakewood	Long Beach	Norwalk	Paramount	Pico Rivera	Signal Hill	Santa Fe Springs	Whittier	La Habra Heights (data not available)	LA County (data not available)
Spanish	36.9%	30.1%	44.5%	8.0%	60.5%	2.2%	3.0%	34.0%	54.2%	72.7%	66.9%	21.5%	48.9%	33.4%	-	-
English	44.2%	31.7%	43.0%	43.4%	31.3%	56.3%	65.1%	53.9%	33.0%	24.0%	30.3%	58.0%	43.1%	61.1%	-	-
Tagalog	4.5%	14.6%	5.0%	10.5%	1.7%	4.0%	7.0%	3.1%	4.2%	0.8%	0.7%	3.7%	2.4%	0.9%	-	-
Korean	2.5%	3.0%	0.8%	11.0%	1.9%	8.3%	0.8%	0.5%	2.1%	-	-	1.6%	2.1%	0.5%	-	-
Chinese	2.1%	4.5%	0.7%	11.8%	0.5%	2.1%	1.1%	0.6%	1.0%	0.1%	0.6%	2.6%	1.0%	1.2%	-	-
Languages of India	1.2%	6.1%	0.3%	4.5%	1.0%	1.3%	0.7%	0.5%	0.8%	0.2%	-	0.5%	0.1%	0.1%	-	-
Vietnamese	0.4%	0.2%	-	-	0.3%	0.7%	1.0%	0.6%	1.0%	-	0.4%	0.9%	-	0.1%	-	-
Arabic	0.4%	0.1%	1.4%	0.3%	0.7%	0.3%	0.4%	0.3%	0.2%	0.3%	0.1%	0.8%	-	-	-	-
Japanese	0.4%	0.2%	0.2%	1.9%	-	0.5%	0.3%	0.4%	0.1%	-	-	0.6%	0.2%	0.3%	-	-
Portuguese	0.4%	3.6%	0.1%	0.3%	0.1%	-	-	0.1%	0.1%	-	-	0.2%	0.1%	-	-	-
Pacific Island Languages	0.3%	1.4%	0.4%	0.5%	-	0.2%	0.8%	0.5%	0.3%	0.4%	-	-	-	-	-	-
Other Asian Languages	0.3%	1.3%	-	1.5%	0.2%	0.3%	0.1%	0.1%	-	-	0.1%	-	-	-	-	-
Thai	0.2%	0.1%	-	0.7%	0.1%	0.1%	0.5%	0.1%	0.4%	0.1%	-	0.4%	0.2%	-	-	-
French	0.2%	-	0.2%	-	0.2%	0.2%	0.7%	0.4%	0.1%	-	-	0.2%	-	0.1%	-	-
Native American Languages	0.1%	0.1%	0.1%	0.2%	0.1%	0.1%	0.1%	0.3%	-	-	-	0.1%	0.5%	0.2%	-	-
German/Yiddish	0.1%	-	0.2%	0.5%	0.1%	-	0.2%	0.2%	-	0.1%	-	-	-	0.2%	-	-
Other Indo-European	0.1%	-	-	-	0.1%	0.4%	0.2%	-	0.2%	-	-	-	0.1%	0.1%	-	-
African Languages	0.1%	-	-	0.4%	0.1%	-	0.2%	0.1%	-	-	-	-	0.1%	0.1%	-	-
Slavic Languages	0.1%	-	-	-	0.3%	-	-	0.2%	-	-	0.1%	0.2%	0.1%	0.1%	-	-
Urdu	0.1%	-	-	0.4%	-	0.1%	-	-	0.3%	-	-	-	-	0.1%	-	-
West Germanic languages	0.1%	0.1%	-	0.1%	-	0.2%	0.2%	-	-	-	-	-	0.2%	-	-	-
Persian	0.1%	-	-	0.1%	0.1%	-	-	0.2%	0.1%	-	-	0.2%	-	-	-	-
Polish	0.1%	-	-	-	-	0.2%	-	-	-	-	-	0.5%	-	-	-	-
Italian	0.0%	0.1%	-	-	-	-	-	-	-	-	-	0.1%	0.1%	0.3%	-	-
Laotian	0.0%	-	-	-	-	0.1%	-	-	-	-	-	0.2%	-	0.2%	-	-
Greek	0.0%	-	-	-	0.2%	-	-	-	-	-	-	-	-	0.1%	-	-
Serbo-Croatian	0.0%	-	-	-	-	-	0.1%	-	-	-	-	0.1%	-	-	-	-
Armenian	0.0%	-	-	-	-	-	-	-	-	-	0.1%	-	-	0.1%	-	-
Scandinavian languages	0.0%	-	-	-	-	-	0.1%	-	-	-	-	-	-	-	-	-
Russian	0.0%	-	-	-	-	-	-	0.1%	-	-	-	-	-	-	-	-
Hungarian	0.0%	-	-	0.1%	-	-	-		-	-	-	-	-	-	-	-
Miao/Hmong	0.0%	-	-	-	-	-	-		-	-	-	-	-	-	-	-

Source: www.neighborhoodscout.com

